Shire of Shark Bay

Minutes of the Ordinary Council meeting held on the 26 October 2016



Festival of Discovery – Shark Bay 1616 Celebrations







DISCLAIMER

No responsibility whatsoever is implied or accepted by the Shire of Shark Bay for any act, omission or statement or intimation occurring during Council/Committee meetings or during formal/informal conversations with Council members or staff.

The Shire of Shark Bay disclaims any liability for any loss whatsoever and howsoever caused arising out of reliance by any person or legal entity on any such act, omission or statement or intimation occurring during Council/Committee meetings or discussions. Any person or legal entity who acts or fails to act in reliance upon any statement, act or omission does so at that person's or legal entity's own risk.

In particular and without derogating in any way from the broad disclaimer above, in any discussion regarding any planning application or application for a licence, any statement or intimation of approval made by a member or officer of the Shire of Shark Bay during the course of any meeting is not intended to be and is not to be taken as notice of approval from the Shire of Shark Bay.

The Shire of Shark Bay advises that no action should be taken on any application or item discussed at a Council meeting and should only rely on **WRITTEN ADVICE** of the outcome and any conditions attaching to the decision made by the Shire of Shark Bay.

Confirmed at the Ordinary Council meeting held on the 30 November 2016 - Signed by the President Cr Cowell _

The minutes of the Ordinary meeting of the Shark Bay Shire Council held in the Council Chamber at the Shark Bay Recreation Centre, Francis Street, Denham on 26 October 2016 commencing at 3.03 pm.

TABLE OF CONTENTS

1.	DECLARATION OF OPENING	3
2.	RECORD OF ATTENDANCES / APOLOGIES / LEAVE OF ABSENCE GRANTE	
3.	RESPONSE TO PREVIOUS PUBLIC QUESTIONS ON NOTICE	3
4.	PUBLIC QUESTION TIME	3 3 4
5.	APPLICATIONS FOR LEAVE	3
5.1	APPLICATION FOR LEAVE OF ABSENCE – COUNCILLOR RIDGLEY	3
5.2	APPLICATION FOR LEAVE OF ABSENCE – COUNCILLOR PRIOR	
6.	PETITIONS	6
7.	CONFIRMATION OF MINUTES	6
7.1	CONFIRMATION OF THE MINUTES OF THE ORDINARY COUNCIL MEETING HELD ON 28	
	September 2016	6
7.2	CONFIRMATION OF THE MINUTES OF THE SPECIAL COUNCIL MEETING HELD ON 12	
	OCTOBER 2016	6
8.	ANNOUNCEMENTS BY THE CHAIR	6 6
9.	PRESIDENT'S REPORT	6
10.	COUNCILLORS' REPORTS	8
11.	ADMINISTRATION REPORT	10
11.1	ORDINARY COUNCIL MEETING DATES FOR 2017	10
12.	FINANCE REPORT	15
12.1	SCHEDULE OF ACCOUNTS PAID TO BE RECEIVED	15
12.2	FINANCIAL REPORTS TO 30 SEPTEMBER 2016	27
12.3	ANNUAL REPORT 2015/2016	58
13.	TOWN PLANNING REPORT	63
13.1	APPLICATION FOR PORTABLE SIGN IN A THOROUGHFARE (KNIGHT TERRACE ROAD	
	RESERVE) – ADJACENT UNIT 1/71 KNIGHT TERRACE, DENHAM	63
13.2	PROPOSED RETAINING WALL – LOT 154 (7) SUNTER PLACE, DENHAM	82
13.3	PROPOSED RETAINING WALL – LOT 23 (36) DENHAM ROAD, DENHAM	87
13.4	PROPOSED HORIZON POWER EASEMENT – UNALLOCATED CROWN LAND LOT 3001	
	HUGHES STREET, DENHAM	93
13.5	PLANNING APPLICATION FOR PROPOSED OFFSHORE AQUACULTURE OPERATION IN	
	WATERWAYS ADJACENT TO NANGA	98
13.6	PROPOSED ACQUISITION OF PORTION OF LOT 3002 FRANCIS ROAD, DENHAM, (TO	
	EXPAND RESERVE 33517)	109
14.	BUILDING REPORT	113
15.	HEALTH REPORT	113
15.1	Amended Health Act 1911 and the New Public Health Act 2016	113
16.	WORKS REPORT	122
17.	TOURISM, RECREATION AND CULTURE REPORT	122
18.	MOTIONS OF WHICH PREVIOUS NOTICE HAS BEEN GIVEN	122
19.	URGENT BUSINESS APPROVED BY THE PERSON PRESIDING OR BY	
	DECISION	122
20.	MATTERS BEHIND CLOSED DOORS	122
21.	DATE AND TIME OF NEXT MEETING	122
22.	CLOSURE OF MEETING	122

1. DECLARATION OF OPENING

The President declared the meeting open at 3.03 pm.

2. RECORD OF ATTENDANCES / APOLOGIES / LEAVE OF ABSENCE GRANTED

ATTENDANCES Cr C Cowell Cr K Capewell Cr L Bellottie Cr K Laundry Cr M Prior	President Deputy President
Cr G Ridgley Vacant Position	Useless Loop / Pastoral Ward
Mr P Anderson Mr B Galvin Mrs R Mettam	Chief Executive Officer Works Manager Executive Assistant
APOLOGIES	
VISITORS	

3. <u>RESPONSE TO PREVIOUS PUBLIC QUESTIONS ON NOTICE</u> There are no previous public questions on notice.

4. PUBLIC QUESTION TIME

Nil

The President opened Public Question Time at 3.03 pm and as there were no public present the President closed Public Question Time at 3.03pm.

5. <u>APPLICATIONS FOR LEAVE</u>

5.1 <u>APPLICATION FOR LEAVE OF ABSENCE – COUNCILLOR RIDGLEY</u> GV00008 – Item pulled as Cr Ridgley in attendance to the meeting

5.2 <u>APPLICATION FOR LEAVE OF ABSENCE – COUNCILLOR PRIOR</u> GV00006

> Author Executive Assistant

Disclosure of Any Interest

Nil

Moved Cr Ridgley Seconded Cr Laundry

Council Resolution

Councillor Prior is granted leave of absence in accordance with Section 2.25 of the *Local Government Act 1995* for the Ordinary meeting of Council scheduled to be held on the 30 November 2016 and 19 December 2016.

6/0 CARRIED

Background

Councillor Prior has applied for leave of absence from the ordinary meeting of Council scheduled for the 30 November 2016 and 19 December 2016. The Council in accordance with Section 2.25 of the *Local Government Act 1995* as amended may by resolution grant leave of absence to a member.

Comment

Councillor Prior has advised the Chief Executive Officer due to work commitments will be unable to attend the Ordinary meeting of Council scheduled to be held on the 30 November 2016 and 19 December 2016 and has requested leave of absence be granted by Council for these two meetings.

I advised it would be prudent to seek Council's approval for the leave to ensure that obligations have been met in accordance with the Local Government Act.

The Council may consider not granting Councillor Prior leave of absence but must include the reasons for the refusal for not granting the leave in the resolution.

Legal Implications

Local Government Act 1995 Section 2.25 Disqualification for Failure to Attend Meetings

- (1) A council may, by resolution grant leave of absence to a member.
- (2) Leave is not to be granted to a member in respect of more than 6 consecutive ordinary meetings of the council without the approval of the minister.
- (3) The granting of leave, or refusal to grant leave and reasons for that refusal, is to be recorded in the minutes for the meeting.
- (4) A member who is absent, without first obtaining leave of the council, throughout 3 consecutive ordinary meetings of the council is disqualified from continuing his or her membership of the council.
- (5) The non-attendance of a member at the time and place appointed for an ordinary meeting of the council does not constitute absence from an ordinary meeting of the council –

Confirmed at the Ordinary Council meeting held on the 30 November 2016 – Signed by the President Cr Cowell ____

- a) If no meeting of the council at which a quorum is present is actually held on that day; or
- b) If the non attendance occurs while
 - i. the member has ceased to act as a member after written notice has been given to the member under section 2.27(3) and before written notice has been given to the member under section 2.27(5)
 - ii. while proceedings in connection with the disqualification of the member have been commenced or are pending; or
 - iii. while the election of the member is disputed and proceedings relating to the disputed election have been commenced and are pending

Policy Implications

There are no policy implications relative to this report.

Financial Implications

There are no financial implications relative to this report.

<u>Strategic Implications</u> There are no strategic implications relative to this report.

Voting Requirements Simple Majority Required

<u>Signatures</u> Chief Executive Officer

I Anderson

Date of Report

17 October 2016

6. <u>PETITIONS</u>

There were no petitions presented to Council.

7. <u>CONFIRMATION OF MINUTES</u>

7.1 <u>CONFIRMATION OF THE MINUTES OF THE ORDINARY COUNCIL MEETING HELD ON 28</u> <u>SEPTEMBER 2016</u>

Moved	Cr Capewell
Seconded	Cr Ridgley

Council Resolution

That the minutes of the Ordinary Council meeting held on 28 September 2016, as circulated to all Councillors, be confirmed as a true and accurate record. 6/0 CARRIED

7.2 <u>CONFIRMATION OF THE MINUTES OF THE SPECIAL COUNCIL MEETING HELD ON 12 OCTOBER</u> 2016

Moved Cr Ridgley Seconded Cr Capewell

Council Resolution

That the minutes of the Special Council meeting held on 12 October 2016, as circulated to all Councillors, be confirmed as a true and accurate record. 6/0 CARRIED

8. ANNOUNCEMENTS BY THE CHAIR

The President announced that there will be a presentation from the RAC after the Ordinary Council meeting.

9. President's Report GV00002

Council Committee Membership

Member Member (Chair)

Member Member (Chair)

Deputy Delegate Deputy Delegate Deputy Delegate

Other Committee Membership Member Audit Committee Western Australian Local Government Association Country Zone – Gascoyne Region Development Assessment Panel Shark Bay 2016 Commemoration Advisory Committee Works Committee Gascoyne Regional Collaboration Group The Aviation Community Consultation Group

Gascoyne Development Commission Board

26 OCTOBER 2016			
Member (Chair) Gascoyne Development Commission Au			
	Risk Sub-Committee		
Acting Chair	Ningaloo-Shark Bay National Landscapes		
Steering Committee			
Member (Chair)	Local Emergency Management Committee		
Member	Gascoyne Tourism Board		
Delegate	Western Australian Local Government Association – State Council		

Meeting Attendance

23 September 2016 27 28	Dirk Hartog Island inspection September Council meeting
29	Gavin Robins – CEO, Gascoyne Development Commission
30	Shark Bay World Heritage Discovery and Visitor Centre – 1616
10 October	Ball ticket prize draw District Emergency Management - Geraldton
12	Interview Dutch journalist
12	Special Meeting of Council
	Community Forum – Festival of Discovery
13	ABC Geraldton – radio interview
14	School assembly – Western Australian Local Government
	Association Roadwise Award
17	Local Emergency Management Committee exercise and
	meeting
20	Duyfken Welcome event – Denham jetty
21	Opening Ceremony – Festival of Discovery
22-24	Dirk Hartog Festival of Discovery events
25	Cape Inscription Dirk Hartog Commemoration
	Official opening of Denham Foreshore
	Official unveiling Union Art Piece - foreshore
	Official unveiling Interactive Multimedia Panels – Discovery
Centre	
	Conclusion of reception and Festival
	A Taste of Shark Bay – Spiegeltent Denham foreshore
26	October Council meeting

<u>Signatures</u> Councillor Date of Report

Councillor Cowell 14 October 2016

Moved Cr Prior Seconded Cr Ridgley

Council Resolution

That the President's activity report for October 2016 be received. 6/0 CARRIED

10. <u>COUNCILLORS' REPORTS</u>

10.1 <u>Cr Prior</u> GV00006

Committee Membership

Member	Audit Committee
Member	Shark Bay Commerce and Tourism Committee
Member	Shark Bay Arts Council
Member	The Aviation Community Consultation Group
Deputy Member	2 nd Deputy for Works Committee

Meeting Attendance

20 October 2016	Duyfken Community Welcome
21	Festival Opening
22	Dirk Hartog Race and Rally Finish
25	Attended the commemoration ceremony at Dirk Hartog Island
25	Community Art Piece and Foreshore Opening
	Festival closing event

<u>Signatures</u>	
Councillor	Councillor Prior
Date of Report	13 October 2016

Moved	Cr Capewell
Seconded	Cr Bellottie

Council Resolution

That Councillor Prior's October 2016 report on activities as Council representative be received.

6/0 CARRIED

10.2 <u>Cr Bellottie</u>

GV00010

Nil Report for the October 2016 Ordinary Council meeting.

10.3 <u>Cr Capewell</u>

GV00005

Committee Membership

Member	Works Committee		
Member	Audit Committee		
Deputy Delegate	Shark Bay Marine Facilities Management Committee		
Deputy Delegate	Regional Road Group		
Deputy Delegate	Gascoyne Zone of Western Australian Local Government Association		

Meeting	Attendance

12 October 2016Attend Special Council meeting26Ordinary Council meeting

<u>Signatures</u>

Councillor

Councillor Capewell

Date of Report 18 October 2016

Moved Cr pRIOR Seconded Cr Bellottie

<u>Council Resolution</u> That Councillor Capewell's October 2016 report on activities as Council representative be received.

6/0 CARRIED

10.4 <u>Cr Ridgley</u> GV00008

Nil Report for the October 2016 Ordinary Council meeting.

10.5 <u>Cr Laundry</u> GV00013

Nil Report for the October 2016 Ordinary Council meeting.

Confirmed at the Ordinary Council meeting held on the 30 November 2016 - Signed by the President Cr Cowell _

11. ADMINISTRATION REPORT

11.1 ORDINARY COUNCIL MEETING DATES FOR 2017

CM00016 <u>Author</u> Executive Assistant

Disclosure of Any Interest Nil

Officer Recommendation

That Council, in accordance with Section 5.25(1)(a) of the *Local Government Act 1995*, approve the following schedule of meeting dates for Council's 2017 Ordinary meetings:

January 2017 – No ordinary meeting of Council to be held; February 2017 – Wednesday 22 Commencing at 3.00 pm in Council Chambers; March 2017 – Wednesday 29 Commencing at 3.00 pm in Council Chambers; April 2017 – Wednesday 26 Commencing at 3.00 pm in Council Chambers; May 2017 – Wednesday 31 Commencing at 3.00 pm in Council Chambers; June 2017 – Wednesday 28 Commencing at 3.00 pm in Council Chambers; July 2017 – Wednesday 26 Commencing at 3.00 pm in Council Chambers; August 2017 – Wednesday 26 Commencing at 3.00 pm in Council Chambers; August 2017 – Wednesday 27 Commencing at 9.30 am at Useless Loop; September 2017 – Wednesday 25 Commencing at 3.00 pm in Council Chambers; November 2017 – Wednesday 29 Commencing at 3.00 pm in Council Chambers;

AMENDMENT TO OFFICERS RECOMMENDATION

Reason: The Council consider that it should vary the scheduled meeting for Useless Loop to the pastoral area.

Moved Cr Bellottie Seconded Cr Capewell

Council Resolution

That Council, in accordance with Section 5.25(1)(a) of the *Local Government Act 1995*, approve the following schedule of meeting dates for Council's 2017 Ordinary meetings:

January 2017 – No ordinary meeting of Council to be held; February 2017 – Wednesday 22 Commencing at 3.00 pm in Council Chambers; March 2017 – Wednesday 29 Commencing at 3.00 pm in Council Chambers; April 2017 – Wednesday 26 Commencing at 3.00 pm in Council Chambers; May 2017 – Wednesday 31 Commencing at 3.00 pm in Council Chambers; June 2017 – Wednesday 28 Commencing at 3.00 pm in Council Chambers; July 2017 – Wednesday 26 Commencing at 3.00 pm in Council Chambers; September 2017 – Wednesday 30 Commencing at 9.30 am at Hamelin Reserve; September 2017 – Wednesday 25 Commencing at 3.00 pm in Council Chambers; November 2017 – Wednesday 29 Commencing at 3.00 pm in Council Chambers; November 2017 – Wednesday 29 Commencing at 3.00 pm in Council Chambers;

December 2017 – Wednesday 20 Commencing at 3.00 pm in Council Chambers. 6/0 CARRIED

Background

The *Local Government Act 1995* Section 5.25 requires the Council to advertise its Ordinary Council meeting dates for the forthcoming year.

Comment

Listed below is a proposed schedule for Council meetings in the year 2017 for consideration and approval:

January 2017 – No ordinary meeting of Council to be held; February 2017 – Wednesday 22 Commencing at 3.00 pm in Council Chambers; March 2017 – Wednesday 29 Commencing at 3.00 pm in Council Chambers; April 2017 – Wednesday 26 Commencing at 3.00 pm in Council Chambers; May 2017 – Wednesday 31 Commencing at 3.00 pm in Council Chambers; June 2017 – Wednesday 28 Commencing at 3.00 pm in Council Chambers; July 2017 – Wednesday 26 Commencing at 3.00 pm in Council Chambers; August 2017 – Wednesday 26 Commencing at 3.00 pm in Council Chambers; October 2017 – Wednesday 30 Commencing at 9.30 am at Useless Loop; September 2017 – Wednesday 25 Commencing at 3.00 pm in Council Chambers; November 2017 – Wednesday 29 Commencing at 3.00 pm in Council Chambers; and December 2017 – Wednesday 20 Commencing at 3.00 pm in Council Chambers; and

Ordinary meetings of Council are held on the last Wednesday of each month unless specifically resolved by Council to allow for other circumstances. As in previous years a meeting has been scheduled to be held at Useless Loop in August 2017 to commence at 9.30am giving enough time to travel to Useless Loop and setup before the meeting.

Council regularly amends its December meeting due to Christmas. The schedule indicates that the December 2017 meeting be held on Wednesday 20 December in lieu of 27 December, being the last Wednesday in the month. There are no other Public Holidays during the 2017 year that affect the Ordinary Council meetings.

Legal Implications

Section 5.25 of the *Local Government Act 1995* and the Local Government Regulations Section 12 Public notice of council or committee meetings –

At least once each year a local government is to give local public notice of the dates on which and the time and place at which -

The ordinary council meetings; and

The committee meetings that are required under the Act to be open to members of the public or that are proposed to be open to members of the public,

are to be held in the next twelve (12) months.

Policy Implications

Policy 1.1 - Meetings of Council

Ordinary Council meetings will be held on the last Wednesday of each month except January, unless resolved by Council to allow for other circumstances.

Financial Implications

The only financial implication is the travel costs associated with all members of Council and Council staff traveling to Useless Loop.

<u>Strategic Implications</u> There are no Strategic Implications association with this report.

<u>Risk Management</u> This is a low risk item to Council.

<u>Voting Requirements</u> Simple Majority Required

<u>Signatures</u>

Chief Executive Officer

I Anderson

Date of Report

5 October 2016

Calendar for Year 2017 (Australia)

<u>January</u>	February	, <u>March</u>
Week Su Mo Tu We Th Fr Sa	Week Su Mo Tu We Th Fr Sa	Week Su Mo Tu We Th Fr Sa
1 <mark>1</mark> 2 3 4 5 6 7	5 1 2 3 4	9 1 2 3 4
2 8 9 10 11 12 13 14	6 5 6 7 8 9 10 11	10 5 <mark>6</mark> 7 8 9 1011
3 15 16 17 18 19 20 21	7 12 13 14 15 16 17 18	11 12 13 14 15 16 17 18
4 22 23 24 25 26 27 28	8 19 20 21 22 23 24 25	12 19 20 21 22 23 24 25
5 29 30 31	9 26 27 28	13 26 27 28 29 30 31
<u>April</u>	May	June
Week Su Mo Tu We Th Fr Sa	Week Su Mo Tu We Th Fr Sa	Week Su Mo Tu We Th Fr Sa
13 1	18 1 2 3 4 5 6	22 1 2 3
14 2 3 4 5 6 7 8	19 7 8 9 10 11 12 13	23 4 <mark>5</mark> 6 7 8 9 10
15 9 10 11 12 13 <mark>14 15</mark>	20 14 15 16 17 18 19 20	24 11 12 13 14 15 16 17
16 16 17 18 19 20 21 22	21 21 22 23 24 25 26 27	25 18 19 20 21 22 23 24
17 23 24 <mark>25</mark> 26 27 28 29	22 28 29 30 31	26 25 26 27 28 29 30
18 30		
<u>July</u>	August	<u>September</u>
Week Su Mo Tu We Th Fr Sa	Week Su Mo Tu We Th Fr Sa	Week Su Mo Tu We Th Fr Sa
26 1	31 1 2 3 4 5	35 1 2
27 2 3 4 5 6 7 8	32 6 7 8 9 10 11 12	36 3 4 5 6 7 8 9
28 9 10 11 12 13 14 15	33 13 14 15 16 17 18 19	37 10 11 12 13 14 15 16
29 16 17 18 19 20 21 22	34 20 21 22 23 24 25 26	38 17 18 19 20 21 22 23
30 23 24 25 26 27 28 29	35 27 28 29 30 31	39 24 <mark>25</mark> 26 27 28 29 30

Confirmed at the Ordinary Council meeting held on the 30 November 2016 – Signed by the President Cr Cowell

31	30 31		
	October	November	December
Wee	k Su Mo Tu We Th Fr Sa	Week Su Mo Tu We Th Fr Sa	Week Su Mo Tu We Th Fr Sa
40	1 2 3 4 5 6 7	44 1 2 3 4	48 1 2
41	8 9 10 11 12 13 14	45 5 6 7 8 9 10 11	49 3 4 5 6 7 8 9
42	15 16 17 18 19 20 21	46 12 13 14 15 16 17 18	50 10 11 12 13 14 15 16
43	22 23 24 25 26 27 28	47 19 20 21 22 23 24 25	51 17 18 19 20 21 22 23
44	29 30 31	48 26 27 28 29 30	52 24 <mark>25</mark> 26 27 28 29 30
			1 31

Confirmed at the Ordinary Council meeting held on the 30 November 2016 – Signed by the President Cr Cowell ____

Holidays and Observances:

ear's Day	21 Mar	Harmony Day			11	Remembrance
	14	Good Friday			Nov	<u>Day</u>
'ear's Day' ed	Apr	<u>Ooou Filuay</u>	5 Jun	Western Australia Day (Western	24	Christmas Eve
	15	Holy Saturday (Most	JJuli	<u>Australia)</u>	Dec	<u>Chilistinas Eve</u>
<u>ia Day</u>	Apr	regions)			25	Christmas Day
Day (Western	16	Easter Day (All)	25	Queen's Birthday (Western	Dec	<u>Chilistinas Day</u>
<u>ia)</u>	Apr	Laster Day (All)	Sep	<u>Australia)</u>	26	Boxing Day
<u>iu)</u>	17	Easter Monday			Dec	Doxing Day
	Apr	<u>Easter Wonday</u>			31	New Year's Eve
	25	ANZAC Day (All)			Dec	<u>INEW I CAI S LVC</u>
	Apr	ANZAC Day (All)				

1 JanNew Year's Day2 Jan'New Year's Day'
observed26Australia Day6Labour Day (Western
Australia)

Confirmed at the Ordinary Council meeting held on the 30 November 2016 – Signed by the President Cr Cowell

12. FINANCE REPORT

12.1 <u>SCHEDULE OF ACCOUNTS PAID TO BE RECEIVED</u> CM00017

> <u>Author</u> Finance Officer / Accounts Payable

Disclosure of any interest Nil

Moved Cr Ridgley Seconded Cr Prior

Council Resolution

That the cheques and electronic payments as per the attached schedules of accounts for payment totalling \$2,262,348.55 be accepted.

6/0 CARRIED

Comment

The schedules of accounts for payment covering -

Municipal fund credit card direct debits for the month of September 2016 totalling \$9,299.88

Municipal fund account cheque numbers 26827 to 26828 totalling \$9,229.72

Municipal fund direct debits to Council for the month of September 2016 totalling \$20,842.56

Municipal fund account electronic payment numbers MUNI 20110 to 20280 totalling \$1,932,077.70

Municipal fund account for September 2016 payroll totalling \$115,264.00

No Trust fund account cheque's were raised for September 2016

Trust fund Police Licensing for September 2016 cheque number 161703 totalling \$21,935.55 and

Trust fund account electronic payment numbers 20151 to 20153, 20156 to 20157, 20195 to 20219, 20269 and 20287 to 20314 totalling \$153,699.14

The schedule of accounts submitted to each member of Council on 21 October 2016 has been checked and are fully supported by vouchers and invoices. All vouchers and invoices have been duly certified as to the receipt of goods and services and the cost of goods and services received.

LEGAL IMPLICATIONS

Section 13.3 of the Local Government (Financial Management) Regulations 1996, requires that a list of payments be presented to Council on a monthly basis.

POLICY IMPLICATIONS

There are no policy implications associated with this item.

FINANCIAL IMPLICATIONS

The payments listed have been disbursed throughout the month.

STRATEGIC IMPLICATIONS

Outcome 1.2 To improve fiscal management practices and procedures and maximise operating revenue and social capital.

RISK MANAGEMENT

These payments have been paid and are subject to internal checks and appraisals and therefore are considered a low risk to council.

Voting Requirements Simple Majority Required

Signature

Author

C Wood

F Anderson

Chief Executive Officer

Date of Report

10 October 2016

SHIRE OF SHARK BAY – CREDIT CARD SEPTEMBER 2016

CREDIT CARD TOTAL \$9,299.88

DATE	NAME	DESCRIPTION	AMOUNT
16/7/2016	THE GOOD GUYS	CORDLESS PHONE PACK – 5 SPAVEN WAY	78.00
1/8/2016	CABCHARGE	TRAVEL - CONFERENCE	32.76
1/8/2016	TAXI	TRAVEL - CONFERENCE	32.13
2/8/2016	INGOGO	TRAVEL - CONFERENCE	32.44
3/8/2016	SPOTLESS FACILITY SERVICES	REFRESHMENTS - CONFERENCE	16.80
4/8/2016	CABCHARGE	TRAVEL - CONFERENCE	9.66
4/8/2016	CABCHARGE	TRAVEL - CONFERENCE	10.50
5/8/2016	HILTON	MEALS – CONFERENCE	46.10
5/8/2016	HILTON	S CAPEWELL (REIMBURSED)	132.00
5/8/2016	HILTON	ACCOMMODATION - CONFERENCE	5881.60
5/8/2016	CABCHARGE	TRAVEL - CONFERENCE	39.80
5/8/2016	CABCHARGE	TRAVEL - CONFERENCE	44.42

EMCD

			\$1,783.26
9/8/2016	THE GOOD GUYS	MICROWAVE – DENHAM HALL	199.00
3/8/2016	LOCAL GOV MANAGERS	CONFERENCE FEES	950.00
2/8/2016	WORLD OF PETS	CREDIT FROM LAST MONTH	-10.58
1/8/2016	WORLD OF PETS	MERCHANDISE SBDC	480.84
16/7/2016	TARGET	CAMERA, FLASH DRIVE, USB-SBDC	164.00

EMFA

13/7/2016	CRAZY DOMAIN	DOMAIN NAME FEES	61.98
20/7/2016	SHARK BAY FUEL	EMFA VEHICLE - FUEL	56.14

26 OCTOBER 2016					
		TELE-CONFERENCE PHONES – DEPOT & COUNCIL			
25/7/2016	THE TELECOM SHOP	CHAMBERS	940.50		
29/7/2016	BUNNINGS	PLANTS 51 DURLACHER	76.49		
2/8/2016	SHIRE OF SHARK BAY (dot)	RETAINED PLATES-WORKS MANAGER'S VEHICLE	25.30		
			\$1,160.41		

SHIRE OF SHARK BAY – DIRECT DEBITS SEPTEMBER 2016

		UL UL	T TEMBER 2010	
D/D	DATE	NAME	DESCRIPTION	AMOUNT
DD13130.1	04/09/2016	AUSTRALIAN ETHICAL	SUPERANNUATION CONTRIBUTIONS	-74.38
DD13130.2	04/09/2016	MACQUARIE SUPER	SUPERANNUATION CONTRIBUTIONS	-194.45
DD13130.3	04/09/2016	PRIME SUPERANNUATION	SUPERANNUATION CONTRIBUTIONS	-189.40
DD13130.4	04/09/2016	AMP SUPERANNUATION	PAYROLL DEDUCTIONS	-550.19
DD13130.5	04/09/2016	CBUS SUPER	SUPERANNUATION CONTRIBUTIONS	-185.96
DD13130.6	04/09/2016	SUN SUPERANNUATION	SUPERANNUATION CONTRIBUTIONS	-185.96
DD13130.7	04/09/2016	AUSTRALIAN SUPER	SUPERANNUATION CONTRIBUTIONS	-372.39
DD13130.8	04/09/2016	REST	SUPERANNUATION CONTRIBUTIONS	-213.96
DD13130.9	04/09/2016	WALGA	PAYROLL DEDUCTIONS	-5067.77
DD13153.1	18/09/2016	AUSTRALIAN ETHICAL	SUPERANNUATION CONTRIBUTIONS	-129.49
DD13153.2	18/09/2016	WESTPAC SECURITIES	SUPERANNUATION CONTRIBUTIONS	-228.83
DD13153.3	18/09/2016	MACQUARIE SUPER	SUPERANNUATION CONTRIBUTIONS	-196.14
DD13153.4	18/09/2016	PRIME SUPERANNUATION	SUPERANNUATION CONTRIBUTIONS	-189.40
DD13153.5	18/09/2016	AMP SUPERANNUATION	PAYROLL DEDUCTIONS	-601.79
DD13153.6	18/09/2016	CBUS SUPER	SUPERANNUATION CONTRIBUTIONS	-185.96
DD13153.7	18/09/2016	SUN SUPERANNUATION	SUPERANNUATION CONTRIBUTIONS	-185.96
DD13153.8	18/09/2016	AUSTRALIAN SUPER	SUPERANNUATION CONTRIBUTIONS	-372.39
DD13153.9	18/09/2016	WALGA SUPER	PAYROLL DEDUCTIONS	-5173.14
DD13130.10	04/09/2016	BT SUPER FOR LIFE	SUPERANNUATION CONTRIBUTIONS	-686.86
DD13130.11	04/09/2016	HOSTPLUS PTY LTD	SUPERANNUATION CONTRIBUTIONS	-1403.28
DD13130.12	04/09/2016	MERCER SUPER TRUST	SUPERANNUATION CONTRIBUTIONS	-230.98
DD13130.13	04/09/2016	MTAA SUPER FUND	SUPERANNUATION CONTRIBUTIONS	-217.70
DD13130.14	04/09/2016	MLC NOMINEES PTY LTD	SUPERANNUATION CONTRIBUTIONS	-164.99

D/D	DATE	NAME
DD13130.15	04/09/2016	AMP SUPERLEADER
DD13130.16	04/09/2016	WESTPAC SECURITIES
DD13153.10	18/09/2016	BT SUPER FOR LIFE
DD13153.11	18/09/2016	HOSTPLUS PTY LTD
DD13153.12	18/09/2016	REST
DD13153.13	18/09/2016	MERCER SUPER TRUST
DD13153.14	18/09/2016	MTAA SUPER FUND
DD13153.15	18/09/2016	MLC NOMINEES PTY LTD
DD13153.16	18/09/2016	AMP SUPERLEADER

DESCRIPTION	AMOUNT
SUPERANNUATION CONTRIBUTIONS	-133.25
SUPERANNUATION CONTRIBUTIONS	-196.26
SUPERANNUATION CONTRIBUTIONS	-686.86
SUPERANNUATION CONTRIBUTIONS	-1756.79
SUPERANNUATION CONTRIBUTIONS	-301.36
SUPERANNUATION CONTRIBUTIONS	-230.98
SUPERANNUATION CONTRIBUTIONS	-229.62
SUPERANNUATION CONTRIBUTIONS	-186.44
SUPERANNUATION CONTRIBUTIONS	-119.63
TOTAL	\$20,842.56

SHIRE OF SHARK BAY – MUNI EFT

		SEPTEMBER 2016		
EFT	DATE	COMPANY	DESCRIPTION	AMOUNT
EFT20110	05/09/2016	SHARK BAY BRIDGE CLUB	PHOTOCOPYING	-300.00
EFT20111	05/09/2016	STATE LIBRARY OF WA	BETTER BEGINNINGS 2016 / 2017	-22.00
EFT20112	05/09/2016	REBECCA STANLEY	REIMBURSEMENT-WEIGHTS FOR GAZEBO	-44.97
EFT20113	05/09/2016	AMANDA BRITTON	POLICE CLEARANCE REIMBURSEMENT	-52.60
EFT20114	05/09/2016	DPAW	MONKEY MIA PASSES	-1800.00
EFT20115	05/09/2016	ELGAS LIMITED	GAS BOTTLES	-332.00
EFT20116	05/09/2016	ENVIROPACIFIC SERVICES PTY LTD	DEPARTMENT OF TRANSPORT FORESHORE-	-6020.17
			FUEL FACILITY RELOCATION	
EFT20117	05/09/2016	FIRE & EMERGENCY SERVICES	2016/17 ESL LEVY	-52537.72
EFT20118	05/09/2016	SHARK BAY FUEL	MONTHLY ACCOUNT AUGUST	-129.35
EFT20119	05/09/2016	HUGGABLE TOYS	MERCHANDISE - SBDC	-244.75
EFT20120	05/09/2016	LANDGATE	RESERVES REPORT	-201.30
EFT20121	05/09/2016	MCLEODS BARRISTERS	LEGAL COSTS	-2262.77
EFT20122	05/09/2016	MARKET CREATIONS	PROJECT MANAGEMENT – SIGNAGE - SBDC	-500.50
			FRONT WINDOW	
EFT20123	05/09/2016	OCLC (UK) LTD	ANNUAL LIBRARY LICENCE	-1863.07

			DBER 2016	
EFT20124	05/09/2016	OSA PRODUCTIONS TRUST	COMMUNITY CONCERT MARCH 2017 RAY RYDER	-550.00
EFT20125	05/09/2016	PROFESSIONAL PC SUPPORT	2 LAPTOPS PLUS HP NOTEBOOK BAGS	-2417.40
EFT20126	05/09/2016	PAPER PLUS OFFICE NATIONAL	STATIONERY	-497.45
EFT20127	05/09/2016	DPAW	MERCHANDISE SBDC	-74.75
EFT20128	05/09/2016	RICHARD CLAUDE MORONEY	CLEAN UP & REMOVE RUBBISH SBDC	-32.00
EFT20129	05/09/2016	SKIPPERS AVIATION	FLIGHTS EARTHCARE REIMBURSABLE	-5385.00
EFT20130	05/09/2016	SHARK BAY NEWSAGENCY	STATIONERY	-349.50
EFT20131	05/09/2016	SHARK BAY CLEANING SERVICE	MONTHLY CLEANING ACCOUNT AUGUST	-19405.80
EFT20132	05/09/2016	MCKELL FAMILY TRUST	MONTHLY-RUBBISH/STREET SWEEPING AUGUST	-10963.75
EFT20133		STRUT & FRET	2016 CELEBRATIONS CONSULTANT	-14850.00
EFT20134		SHARK BAY CAR HIRE	CAR HIRE TO TRANSPORT DOCTOR	-495.00
EFT20135		ST JOHN AMBULANCE	HEART START MACHINE FOR SBDC	-1440.00
EFT20136	05/09/2016		SMS - PUBLIC WITH COMMUNITY MESSAGES	-2447.00
EFT20137		COOK'S TOURS	ADVERTISING FULL PAGE COOKS TOURS	-1350.00
EFT20138		TELEMALL	MESSAGE ON HOLD FEE	-355.30
EFT20139	05/09/2016	UDLA	DENHAM VISITOR INFORMATION BAY	-4070.00
	00/00/0040		ARCHITECTURAL CONCEPT DESIGN	004.40
EFT20140		M & B SALES	MATERIALS FOR CAPE INSCRIPTION	-864.40
EFT20141	06/09/2016	AIR CONDITIONING WHOLESALERS	AIR VENT FOR RECREATION CENTRE	-530.86
EFT20142	06/09/2016	AUSTRAL PLUMBING	ONGOING REFURBISHMENT TO OLD JAIL	-4686.00
EFT20143	06/09/2016	BLACKWOODS ATKINS	MATERIALS FOR DOOR AT DEPOT WORKSHOP	-725.12
EFT20144	06/09/2016		MATERIALS – CAPE INSCRIPTION MAINTENANCE	-389.13
EFT20145	06/09/2016		UNBLOCK DUMP POINT SUPPLIES FOR OUTSIDE CREW	-108.90 -401.61
EFT20146 EFT20147	06/09/2016		AIRCONDITIONER- SHOP 6 MCCLEARY BUILDING	-401.81 -580.00
EFT20147 EFT20148	06/09/2016	MITCHELL & BROWN, PRESTIGE	REPAIRS TO AC IN UNIT 6	-925.10
EFT20148 EFT20149	06/09/2016	SOFTFALLGUYS	TO SUPPLY AND INSTALL 63M2 SOFTFALL	-925.10 -7010.96
EFT20149 EFT20150	06/09/2016	UNIVERSAL MARINA SYSTEMS	TO MANUFACTURE, DELIVER AND SUPERVISE	-31070.46
EF120130	00/09/2010	UNIVERSAL MARINA STSTEMS	INSTALLATION OF PONTOON	-31070.40
EFT20151		TRUST		
EFT20154		EARTHCARE	DENHAM FORESHORE REVITALISATION PROJECT	-390909.48
EFT20155	13/09/2016	ERTECH PTY LTD	CONTRACT FOR DENHAM FORESHORE DOT AREA	-1094497.00

EFT20156	20157	TRUST		
EFT20158	14/09/2016	JOHN JAMES WILSON	CONCRETE FOR ROUNDABOUT WALL @ IGA	-786.50
EFT20159	14/09/2016	REBECCA STANLEY	CDO CONFERENCE - MEALS	-120.09
EFT20160	14/09/2016	AIR LIQUIDE	HIRE OF CYLINDERS	-1229.90
EFT20161	14/09/2016	A & O FACILITY MANAGEMENT	DEVELOPMENT OF MAINTENANCE REPORT	-12870.00
EFT20162	14/09/2016	AUSTRALIA POST	MONTHLY ACCOUNT AUGUST	-301.70
EFT20163	14/09/2016	SHARK BAY AVIATION	FLIGHTS TO USELESS LOOP - COUNCILLORS AND	-1320.00
			STAFF - COUNCIL MEETING-AUGUST	
EFT20164	14/09/2016	BOOKEASY AUSTRALIA PTY LTD	BOOKEASY COMMISSION AUGUST	-950.19
EFT20165	14/09/2016	BOC LIMITED	CONTAINER RENTAL	-34.05
EFT20166	14/09/2016	EARTHCARE	FORESHORE RAMP-CONTRACTOR	-20900.00
EFT20167	14/09/2016	ELGAS LIMITED	GAS BOTTLE	-166.00
EFT20168	14/09/2016	DENHAM IGA X-PRESS	MONTHLY ACCOUNT - AUGUST	-855.98
EFT20169	14/09/2016	GEARING BUTCHER'S	SUPPLIES FOR OUTSIDE CREW	-293.26
EFT20170	14/09/2016	GASCOYNE OFFICE EQUIPMENT	PHOTOCOPIER REPAIRS	-180.00
EFT20171	14/09/2016	REFUEL AUSTRALIA	MONTHLY ACCOUNT AUGUST	-12370.01
EFT20172	14/09/2016	GETAWAY OUTDOOR GERALDTON	CHEMICAL TOILETS – CAPE INSCRIPTION	-487.95
EFT20173	14/09/2016	GRAY & LEWIS	PLANNING ADVICE	-3588.75
EFT20174	14/09/2016	GYPSUM SUPPLIES	GYPSUM FOR FORESHORE GARDENS	-485.35
EFT20175	14/09/2016	HORIZON POWER	STREET LIGHTING	-3361.55
EFT20176	14/09/2016	HORIZON POWER	ELECTRICITY BI MONTHLY ACCOUNT	-2482.95
EFT20177	14/09/2016	HUGGABLE TOYS	MERCHANDISE SBDC	-328.63
EFT20178	14/09/2016	TOLL IPEC PTY LTD	FREIGHT WEEKLY ACCOUNT	-98.65
EFT20179	14/09/2016	J & T FREIGHT	FREIGHT-BI -MONTHLY ACCOUNT	-1295.90
EFT20180	14/09/2016	JASON SIGNMAKERS	ROADS TO RECOVERY SIGNS	-2866.05
EFT20181	14/09/2016	JOANNA YORKE	REIMBURSEMENT - DEPT OF TRANSPORT	-185.51
			LICENSING TRAINING	
EFT20182		LANDGATE	GRV VALUATION	-64.70
EFT20183	14/09/2016	TRUE VALUE HARDWARE	MONTHLY ACCOUNT-AUGUST	-1711.00
EFT20184	14/09/2016	RHONDA JOY METTAM	REIMBURSEMENT DISWASHER TABLETS-	-27.99
			RECREATION CENTRE	
EFT20185		PROFESSIONAL PC SUPPORT	REMOTE SERVER MAINTENANCE	-35.00
EFT20186		PERTH STITCHINGS	MERCHANDISE SBDC	-1276.00
EFT20187	14/09/2016	BUCKINGHAM PEWTER	MERCHANDISE SBDC	-1839.20

		26 OCTC	DBER 2016	
EFT20188	14/09/2016	SHARK BAY COMMUNITY	SPORTS AND REC CENTRE MANAGEMENT	-5511.00
EFT20189	14/09/2016	SHARK BAY CLEANING SERVICE	CLEANING UNIT 6/34, GAS BOTTLES LITTLE	-816.50
			LAGOON	
EFT20190	14/09/2016	SHARK BAY ARTS COUNCIL INC	SHARK BAY ART AWARDS 2016	-7000.00
EFT20191	14/09/2016	MCKELL FAMILY TRUST	REPAIR AND PAINTING - SIGN SBDC	-1188.00
EFT20192	14/09/2016	SAFE MASTER SAFETY PRODUCTS	HEIGHT SAFETY INSPECTION FOR SBDC AND	-2158.20
			RECREATION CENTRE	
EFT20193	14/09/2016	TOTALLY WORKWEAR	DEPOT STAFF UNIFORM AND SAFETY BOOTS	-7098.76
EFT20194	14/09/2016	WEST AUSTRALIAN NEWSPAPERS	TRAVEL FEATURE IN SATURDAY'S PAPER	-440.00
EFT20195	20219	TRUST		
EFT20220	28/09/2016	TREMOR EARTHMOVING	SEMI SIDE TIPPER LOAD OF RIVER STONE.	-1188.00
EFT20221	28/09/2016	TOP COLOUR	REFLECTIVE KERB NUMBERING	-8280.00
EFT20222	28/09/2016	AUSTRAL PLUMBING	ONGOING REFURBISHMENT TO OLD JAIL	-4719.00
EFT20223	28/09/2016	ART ON THE MOVE	COST FOR BOTANICA EXHIBITION	-990.00
EFT20224	28/09/2016	AUSCOINSWEST	MERCHANDISE - SBDC	-173.80
EFT20225	28/09/2016	BUNNINGS BUILDING	ESKY – USELESS LOOP CAMP	-289.00
EFT20226	28/09/2016	BATAVIA COAST REPLICA BOAT	SPONSORSHIP IN DIRK HARTOG VOYAGE OF	-500.00
	00/00/0040			5000.00
EFT20227	28/09/2016	BURTON TILING MAINTENANCE	TILING WORKS FOR FORESHORE TOILETS	-5280.00
EFT20228 EFT20229	28/09/2016 28/09/2016	BEST WESTERN INN CARNARVON DPAW	ACCOMMODATION-TRAINING DOT MONKEY MIA PASSES	-153.00 -1188.00
EFT20229 EFT20230	28/09/2016	CDP MEDIA PTY LTD	REPAIR TO MULTIMEDIA HARDWARE &	-1188.00 -884.40
EF120230	20/09/2010		SOFTWARE SBDC	-004.40
EFT20231	28/09/2016	CHUBB FIRE & SECURITY LTD	SECURITY MONITORING	-139.67
EFT20232	28/09/2016	COATES HIRE	HIRE OF FLOOR SANDER	-534.92
EFT20232	28/09/2016	CARNARVON MOTOR GROUP	NEW TOYOTA HILUX	-47546.25
EFT20234	28/09/2016	COVS AUTOMOTIVE	MATERIALS FOR SIDE TIPPER	-310.16
EFT20235	28/09/2016	CDH ELECTRICAL	REWIRE-162 LIGHT FITTINGS SBDC	-7700.00
EFT20236	28/09/2016	DIRK HARTOG ISLAND TOURS	TRANSPORTATION BY BARGE TO DIRK HARTOG	-680.00
21 120200	20,00,2010		ISLAND-FOR CAPE INSCRIPTION MAINTENANCE	000100
EFT20237	28/09/2016	ELGAS LIMITED	GAS BOTTLES	-332.00
EFT20238	28/09/2016	SHARK BAY SUPERMARKET	MONTHLY ACCOUNT AUGUST	-784.18
EFT20239	28/09/2016	GEARING BUTCHER'S	SUPPLIES FOR OUTSIDE CREW	-162.61
EFT20240	28/09/2016	THINK WATER GERALDTON	MATERIALS MAINTENANCE TOWN OVAL	-85.70

		26 OCTC	DBER 2016	
EFT20241	28/09/2016	HORIZON POWER	ELECTRICITY – SES-ST JOHN ACCOUNT	-545.40
EFT20242	28/09/2016	HAMES SHARLEY	PROJECT MANAGEMENT-FORESHORE	-5478.00
EFT20243	28/09/2016	HUGGABLE TOYS	MERCHANDISE SBDC	-240.13
EFT20244	28/09/2016	ILLUMINATED DESIGN	MUSEUM LIGHTING UPGRADE	-16500.00
EFT20245	28/09/2016	TOLL IPEC PTY LTD	FREIGHT – WEEKLY ACCOUNT	-335.66
EFT20246	28/09/2016	JOANNA YORKE	BUILDING TRAINING - GERALDTON	-123.76
EFT20247	28/09/2016	LGIS WORKCARE	ADJUSTMENT TO INSURANCE 15/16	-182.36
EFT20248	28/09/2016	MARKET CREATIONS	EXIT SIGNAGE FOR THE MUSEUM	-572.00
EFT20249		PEST-A-KILL	TERMITE TREATMENT-KEEPERS QUARTERS	-13330.00
EFT20250		PROFESSIONAL PC SUPPORT	REMOTE SERVER MAINTENANCE	-486.30
EFT20251		PAINT N QUIP	PAINT FOR TOWN HALL EXTERIOR	-2125.20
EFT20252		PERTH STITCHINGS	COMMUNITY HOST T SHIRTS	-804.10
EFT20253	28/09/2016		MERCHANDISE SBDC	-1347.50
EFT20254	28/09/2016		MONKEY MIA PASSES SBDC	-4150.00
EFT20255	28/09/2016		CLEAN UP AND REMOVE RUBBISH SBDC	-32.00
EFT20256	28/09/2016		RENT ON 34 HUGHES ST	-1127.00
EFT20257	28/09/2016		FLIGHTS MR F BURKE, K D'ALTON, A WATKINS	-2872.00
EFT20258		SHARK BAY SERVICES	2 X S80D26R BATTERIES	-390.00
EFT20259		STATEWIDE BEARINGS	FINAL DRIVE BEARING FOR PP124	-66.99
EFT20260		SHARK BAY RESOURCE CENTRE	PHOTOCOPYING	-381.50
EFT20261	28/09/2016		FREIGHT	-198.68
EFT20262	28/09/2016	1616 SALT CO. PTY LTD	MERCHANDISE SBDC	-1417.00
EFT20263	28/09/2016	MCKELL FAMILY TRUST	REPAINTING OF DISPLAY BOXES SBDC	-563.20
EFT20264	28/09/2016	SOFTFALLGUYS	TO SUPPLY AND INSTALL SOFTFALL	-10516.44
EFT20265	28/09/2016	NORTHERN GLASS	GLASS FOR OLD JAIL	-112.23
EFT20266	28/09/2016	SHARK BAY RESOURCES	COUNCIL MEETING CATERING - AUGUST	-402.00
EFT20267	28/09/2016	TELSTRA	MONTHLY ACCOUNT	-2492.18
EFT20268	28/09/2016	WORLEYPARSONS SERVICES	PROVISION OF CONSULTANCY-DENHAM	-14095.73
FFT00000		TDUCT	FORESHORE REVITALISATION	
EFT20269	00/00/0040			440.05
EFT20270			MAINTENANCE 80 DURLACHER ST	-416.35
EFT20271	30/09/2016			-300.30
EFT20272	30/09/2016	MCLEODS SOLICITORS	ANNUAL AUDIT 2016	-165.00
EFT20273	30/09/2016	NINGALOO DESIGNS	MERCHANDISE SBDC	-1730.00

		26 OCT	OBER 2016		
EFT20274	30/09/2016	PROFESSIONAL PC SUPPORT	REMOTE SERVER MAINTENANCE		-105.01
EFT20275	30/09/2016	PERTH STITCHINGS	MERCHANDISE SBDC		-753.50
EFT20276	30/09/2016	SHARK BAY NEWSAGENCY	MONTHLY ACCOUNT		-470.30
EFT20277	30/09/2016	SHARK BAY RESOURCE CENTRE	SENIORS WEEK ACTIVITY		-200.00
EFT20278	30/09/2016	1616 SALT CO. PTY LTD	MERCHANDISE SBDC		-349.20
EFT20279	30/09/2016	SUNPRINTS CLOTHING	MERCHANDISE SBDC		-4200.90
EFT20280	30/09/2016	SANTALEUCA SANDLEWOOD	MERCHANDISE SBDC		-160.60
				TOTAL	\$1,932,077.70

		SHIRE OF SH	IARK BAY – TRUST CHEQUE	
		SEPTEMBER 20	016 TRUST CHEQUE # 161703	
CHQ	DATE	NAME	DESCRIPTION	AMOUNT
161703	30/09/2016	COMMISSIONER OF POLICE	POLICE LICENSING SEPTEMBER 2016	-21935.55

SHIRE OF SHARK BAY – TRUST EFT

SEPTEMBER 2016

EFT 20151-20153, 20156, 20157, 20195-20219, 20269, 20287-20314

EFT	Date	Name	Description	Amount
EFT20151	08/09/2016	MEGAN ROSS	GYM CARD DEPOSIT REFUND	-20.00
EFT20152	08/09/2016	NARELLE LUKINS	GYM CARD DEPOSIT REFUND	-20.00
EFT20153	08/09/2016	RAYMOND WISCOMBE	LIBRARY CARD DEPOSIT REFUND	-50.00
EFT20156	13/09/2016	KEVIN JACKSON	LIBRARY CARD DEPOSIT REFUND	-50.00
EFT20157	14/09/2016	PHIL THOMSON	GYM CARD REFUND	-20.00
EFT20195	16/09/2016	LINDA BUTTERLY	GYM CARD REFUND	-20.00
EFT20196	16/09/2016	SHIRE OF SHARK BAY	GYM CARD DEPOSIT FORFEIT	-140.00
EFT20197	21/09/2016	JAMES SNR POLAND	BOOKEASY 15/9/16	-172.00
EFT20198	21/09/2016	MAC ATTACK FISHING	BOOKEASY 15/9/16	-212.50
EFT20199	21/09/2016	BOTANICA PHOTOGRAPHY	BOOKEASY 15/9/16	-20.00
EFT20200	21/09/2016	BAY LODGE MIDWEST OASIS	BOOKEASY 15/9/16	-360.80
EFT20201	21/09/2016	CASSA'S COTTAGE	BOOKEASY 15/9/16	-272.00

		26 OC	CTOBER 2016	
EFT20202	21/09/2016	SHARK BAY COASTAL TOURS	BOOKEASY 15/9/16	-850.00
EFT20203	21/09/2016	DENHAM SEASIDE CARAVAN	BOOKEASY 15/9/16	-699.35
EFT20204	21/09/2016	ECO ADVENTURES DIRK HARTOG	BOOKEASY 15/9/16	-2812.50
EFT20205	21/09/2016	HARTOG COTTAGES	BOOKEASY 15/9/16	-2980.00
EFT20206	21/09/2016	HINCHY PUBLICATIONS	BOOKEASY 15/9/16	-22.16
EFT20207	21/09/2016	INTEGRITY COACH LINES	BOOKEASY 15/9/16	-282.20
EFT20208	21/09/2016	MONKEY MIA YACHT CHARTERS	BOOKEASY 15/9/16	-5426.08
EFT20209	21/09/2016	MONKEYMIA WILDSIGHTS	BOOKEASY 15/9/16	-2271.20
EFT20210	21/09/2016	NINGALOO REEF RESORT	BOOKEASY 15/9/16	-458.15
EFT20211	21/09/2016	NANGA BAY RESORT	BOOKEASY 15/9/16	-217.00
EFT20212	21/09/2016	WA OCEAN PARK PTY LTD	BOOKEASY 15/9/16	-289.00
EFT20213	21/09/2016	OCEANSIDE VILLAGE	BOOKEASY 15/9/16	-294.80
EFT20214	21/09/2016	SHARK BAY HOTEL MOTEL	BOOKEASY 15/9/16	-212.50
EFT20215	21/09/2016	SHARK BAY HOLIDAY COTTAGES	BOOKEASY 15/9/16	-459.00
EFT20216	21/09/2016	SHARKBAY CARAVAN PARK	BOOKEASY 15/9/16	-238.00
EFT20217	21/09/2016	SHIRE OF SHARK BAY	BOOKEASY COMMISSION TO 15/9/16	-2412.77
EFT20218	21/09/2016	TRADEWINDS APARTMENTS	BOOKEASY 15/9/16	-739.20
EFT20219	21/09/2016	WULA GUDA NYINDA (CAPES)	BOOKEASY 15/9/16	-350.24
EFT20269	30/09/2016	SHIRE OF SHARK BAY	TRANSFER TO MUNI-RECREATION UPGRADE	-96781.24
EFT20287	30/09/2016	JAMES SNR POLAND	BOOKEASY SEPTEMBER 2016	-32.00
EFT20288	30/09/2016	MAC ATTACK CHARTERS	BOOKEASY SEPTEMBER 2016	-2035.00
EFT20289	30/09/2016	SHARK BAY AVIATION	BOOKEASY SEPTEMBER 2016	-1198.50
EFT20290	30/09/2016	BAY LODGE MIDWEST OASIS	BOOKEASY SEPTEMBER 2016	-2328.50
EFT20291	30/09/2016	BLUE LAGOON PEARLS	BOOKEASY SEPTEMBER 2016	-199.50
EFT20292	30/09/2016	CASSA'S COTTAGE	BOOKEASY SEPTEMBER 2016	-816.00
EFT20293	30/09/2016	SHARK BAY COASTAL TOURS	BOOKEASY SEPTEMBER 2016	-1922.70
EFT20294	30/09/2016	DIRK HARTOG ISLAND TOURS	BOOKEASY SEPTEMBER 2016	-824.50
EFT20295	30/09/2016	DENHAM SEASIDE PARK	BOOKEASY SEPTEMBER 2016	-386.74
EFT20296	30/09/2016	ECO ADVENTURES DIRK	BOOKEASY SEPTEMBER 2016	-371.00
EFT20297	30/09/2016	HARTOG COTTAGES	BOOKEASY SEPTEMBER 2016	-638.00
EFT20298	30/09/2016	HINCHY PUBLICATIONS	BOOKEASY SEPTEMBER 2016	-22.16
EFT20299	30/09/2016	INTEGRITY COACH LINES	BOOKEASY SEPTEMBER 2016	-177.65
EFT20300	30/09/2016	MONKEY MIA YACHT CHARTERS	BOOKEASY SEPTEMBER 2016	-3965.28

		26 OC	CTOBER 2016	
EFT20301	30/09/2016	MONKEYMIA WILDSIGHTS	BOOKEASY SEPTEMBER 2016	-3313.57
EFT20302	30/09/2016	NINGALOO REEF RESORT	BOOKEASY SEPTEMBER 2016	-525.00
EFT20303	30/09/2016	NANGA BAY RESORT	BOOKEASY SEPTEMBER 2016	-420.50
EFT20304	30/09/2016	WA OCEAN PARK PTY LTD	BOOKEASY SEPTEMBER 2016	-3927.00
EFT20305	30/09/2016	PATRICA ANDREW	BOOKEASY SEPTEMBER 2016	-480.00
EFT20306	30/09/2016	SHARK BAY SCENIC QUAD BIKE	BOOKEASY SEPTEMBER 2016	-204.00
EFT20307	30/09/2016	RAC TOURISM ASSETS P/L	BOOKEASY SEPTEMBER 2016	-336.32
EFT20308	30/09/2016	SHARK BAY COACHES	BOOKEASY SEPTEMBER 2016	-105.60
EFT20309	30/09/2016	SHARK BAY HOLIDAY COTTAGES	BOOKEASY SEPTEMBER 2016	-1105.00
EFT20310	30/09/2016	SHARKBAY CARAVAN PARK	BOOKEASY SEPTEMBER 2016	-1504.50
EFT20311	30/09/2016	SAILS GERALDTON	BOOKEASY SEPTEMBER 2016	-106.25
EFT20312	30/09/2016	SHIRE OF SHARK BAY	COMMISSION SEPTEMBER 2016	-3981.74
EFT20313	30/09/2016	TRADEWINDS SEAFRONT	BOOKEASY SEPTEMBER 2016	-563.20
EFT20314	30/09/2016	WULA GUDA NYINDA (CAPES)	BOOKEASY SEPTEMBER 2016	-3056.24
			TOTAL	\$153,699.14

12.2 FINANCIAL REPORTS TO 30 SEPTEMBER 2016

CM00017 <u>Author</u> Executive Manager Finance and Administration

Disclosure of Any Interest

Nil

Moved Cr Capewell Seconded Cr Ridgley

Council Resolution

That the monthly financial report to 30 September 2016 as attached be received. 6/0 CARRIED

<u>Comment</u>

As per the requirements of Section 6.4 of the Local Government Act 1995 and Regulation 34 of the Local Government Accounting (Financial Management) Regulations 1996, the following monthly financial reports to **30 September 2016** are attached.

LEGAL IMPLICATIONS

Section 34 of the Local Government (Financial Management) Regulations 1996, requires a financial report to be submitted to Council on a monthly basis.

POLICY IMPLICATIONS

There are no policy implications associated with this item.

FINANCIAL IMPLICATIONS

The financial report shows that the finances of the Shire are in line with its adopted budget.

STRATEGIC IMPLICATIONS

Outcome 1.2 To improve fiscal management practices and procedures and maximise operating revenue and social capital.

RISK MANAGEMENT

The financial report reports on the current financial status and this is currently viewed as a low risk to Council.

Voting Requirements Simple Majority Required

Signature Author Chief Executive Officer Date of Report

C Wood P Anderson 12 October 2016

	1	SHIRE OF	SHARK BAY	1 1	
	N	IONTHLY FIN	ANCIAL REPO	RT	
	For the Peri	od Ended 30	September 2	016	
		LOCAL GOVERI	NMENT ACT 1995		
LO	CAL GOVERNME	ENT (FINANCIAL	MANAGEMENT)	REGULATIONS 19	996
		ταρί ε Οε	CONTENTS		
			CONTEINIS		
Compilation F	Report				
Monthly Sum	mary Informatio	n			
Statement of	Financial Activity	y by Program			
Statement of	Financial Activity	y By Nature or Ty	pe		
Statement of	Capital Acquisiti	ons and Capital F	unding		
Statement of	Budget Amendm	ients			
Note 1	Significant Acco	unting Policies			
Note 2	Explanation of N	Aaterial Variances	5		
Note 3	Net Current Fun	ding Position			
Note 4	Cash and Invest	ments			
Note 6	Receivables				
Note 7	Cash Backed Res	serves			
Note 8	Capital Disposal	S			
Note 9	Rating Informat	ion			
Note 10	Information on	Borrowings			
Note 11	Grants and Cont	tributions			
Note 12	Trust				
Note 13	Capital Acquisit	ions			

			SHARK BAY							
			INANCIAL ACTIVI	ГҮ						
	_		porting Program)							
	Fo	or the Period Ende	ed 30 September 3	2016						
YTD YTD Var. \$ Var. %										
		6 mm		Actual						
	Note	Annual Budget	Budget (a)	(b)	(b)-(a)	(b)-(a)/(a)	Var			
Operating Revenues	Note	\$	(a) \$	(B) \$	\$	%				
Governance		5,000	- - -	8,532	8,532	0.00%				
General Purpose Funding - Rates	9	1,242,752	1,234,628	1,216,169	(18,459)	(1.50%)	▼			
General Purpose Funding - Other		1,955,540	480,751	483,034	2,283	0.5%				
.aw, Order and Public Safety		52,830	11,907	5,025	(6,882)	(58%)	▼			
Health		750	750	995	245	32.67%				
Housing Community Amenities		84,760 284,000	21,201 221,749	21,106 219,839	(95) (1,910)	(0.4%) (0.86%)	•			
Recreation and Culture		520,150	149,036	204,710	55,674	37.4%				
Fransport		4,310,014	3,116,603	3,442,728	326,125	10.5%				
Economic Services		1,130,314	575,842	544,534	(31,308)	(5.4%)	•			
Other Property and Services		34,000	8,499	18,956	10,457	123.0%				
Total Operating Revenue		9,620,110	5,820,966	6,165,628	344,662	5.92%				
Operating Expense										
Governance		(307,761)	(108,179)	(88,196)	19,983	(18.5%)				
General Purpose Funding		(118,973)	(32,368)	(31,272)	1,096	(3.4%)				
.aw, Order and Public Safety		(303,147)	(89,135)	(88,340)	795	(0.9%)				
Health		(65,372)	(6,205)	(14,192)	(7,987)	128.7%	▼			
Housing		(184,713)	(50,678)	(39,097)	11,581	(22.9%)				
Community Amenities		(620,366)	(166,181)	(135,173)	31,008	(18.7%)				
Recreation and Culture		(2,099,333)	(498,811)	(558,857)	(60,046)	12.0%	▼			
Fransport		(5,266,537)	(4,191,621)	(2,365,973)	1,825,648	(43.6%)				
Economic Services		(1,773,085)	(653,621)	(685,210)	(31,589)	4.8%	▼			
Other Property and Services		(33,500)	(18,997)	(16,664)	2,333	(12.3%)				
Total Operating Expenditure		(10,772,787)	(5,815,796)	(4,022,974)	1,792,822	(30.8%)				
Funding Balance Adjustments										
Add back Depreciation		1,782,700	445,680	443,312	(2,368)					
Adjust (Profit)/Loss on Asset Disposal	8	3,343	0	20,410	20,410					
Adjust Provisions and Accruals		0	0	0						
Net Cash from Operations		633,366	450,850	2,606,376	2,155,526	478.10%				
Capital Revenues					(225.510)	(=0.004)				
Grants, Subsidies and Contributions	11	1,388,106	541,306	144,687	(396,619)	(73.3%)				
Proceeds from Disposal of Assets	8	115,000	55,062	55,062	0	0.0%				
Total Capital Revenues		1,503,106	596,368	199,749	(396,619)	(66.5%)				
Capital Expenses and Held for Resale										
Land and Buildings	13	(200,000)	(88,000)	(31,416)	56,584	64.30%				
nfrastructure - Roads	13	(1,345,789)	(292,825)	(295,403)	(2,578)	(0.9%)	-			
nfrastructure - Public Facilities	13	(1,345,789)	(1,270,130)	(1,111,869)	158,261	12.5%				
nfrastructure - Public Facilities	13	(1,771,341)	(1,270,130)	(38,280)	(25,779)	(206.2%)	-			
nfrastructure - Streetscapes	13	(50,000)	(12,501)	(38,280)	(25,779)	0.00%				
nfrastructure - Drainage	13	(40,000)	0	0	0	0.00%				
Heritage Assets	13	(110,000)	(98,000)	(52,172)	45,828	46.8%	-			
Plant and Equipment	13	(865,000)	(200,000)	(194,015)	5,985	3.0%				
Furniture and Equipment	13	(10,000)	(200,000)	(1,458)	(1,458)	0.00%	-			
Total Capital Expenditure		(4,452,130)	(1,961,456)	(1,438)	236,843	12.1%	•			
		(7,732,130)	(1,201,730)	(2), 27,013]	230,043	12.1/0				
Net Cash from Capital Activities		(2,949,024)	(1,365,088)	(1,524,864)	(159,776)	(11.70%)				
		(-,-,-,	(_,_,_,,,,,,,,,,,,,,,,,,,,,,,,,,,,,,,,,	<u>,_,</u> ,,,,,,,,,,,,,,,,,,,,,,,,,,,,,,,,	(200),701	(
Financing										
Proceeds from New Debentures					0					
Transfer from Reserves	7	1,382,458	0	0	0	0.00%				
Repayment of Debentures	10	(63,588)	(23,560)	(23,561)	(1)	(0.0%)				
Transfer to Reserves	7	(415,707)	0	0	0	0.0%				
Net Cash from Financing Activities		903,163	(23,560)	(23,561)	(1)	(0.00%)				
Net Operations, Capital and Financing		(1,412,495)	(937,798)	1,057,951	1,995,749	212.81%				
Opening Funding Surplus(Deficit)	3	1,412,495	1,412,495	1,386,714	(25,781)					
Closing Funding Surplus(Deficit)	3	0	474,697	2,444,665	1,969,968	(414.99%)				

26 OC	TOBE	R 2016		
	OF SHAF			
STATEMENT O	F FINAN	CIAL ACTIVITY		
• •	ature or			
For the Period Er	nded 30	September 2016		
			YTD	YTD
	Note	Annual Budget	Budget (a)	Actual (b)
Operating Revenues	Note	\$	ş	\$
Rates	9	1,233,252	1,232,252	1,211,172
Operating Grants, Subsidies and				
Contributions	11	6,896,734	4,021,637	3,616,884
Fees and Charges Interest Earnings		1,201,174 68,540	436,829 10,002	468,384
Other Revenue		217,000	120,247	855,744
Profit on Disposal of Assets	8	3,410	0	
Total Operating Revenue		9,620,110	5,820,967	6,165,628
Operating Expense				
Employee Costs		(2,158,915)	(505,904)	(421,878)
Materials and Contracts		(6,295,604)	(4,699,093)	(2,902,604)
Utility Charges		(145,960)	(36,441)	(32,395)
Depreciation on Non-Current Assets Interest Expenses		(1,782,700) (17,505)	(445,680) (2,305)	(443,312) (1,445)
Insurance Expenses		(17,505)	(2,305)	(1,445) (96,412)
Other Expenditure		(204,500)	(44,624)	(104,519)
Loss on Disposal of Assets	8	(6,753)	0	(20,409)
Total Operating Expenditure		(10,772,787)	(5,815,797)	(4,022,974)
Funding Balance Adjustments				
Add back Depreciation		1,782,700	445,680	443,312
Adjust (Profit)/Loss on Asset Disposal	8	3,343	0	20,410
Adjust Provisions and Accruals		0	0	C
Net Cash from Operations		633,366	450,850	2,606,376
Capital Revenues				
Grants, Subsidies and Contributions	11	1 288 100	F 41 200	144,687
Proceeds from Disposal of Assets	8	1,388,106 115,000	541,306 55,062	55,062
Total Capital Revenues	0	1,503,106	596,368	199,749
Capital Expenses			,	
Land Held for Resale			0	C
Land and Buildings	13	(200,000)	(88,000)	(31,416)
Infrastructure - Roads	13	(1,345,789)	(292,825)	(295,403)
Infrastructure - Public Facilities	13	(1,771,341)	(1,270,130)	(1,111,869)
Infrastructure - Streetscapes	13	(60,000)	(12,501)	(38,280)
Infrastructure - Footpaths Infrastructure - Drainage	13	(50,000)	0	
Heritage Assets	13 13	(40,000) (110,000)	(98,000)	(52,172)
Plant and Equipment	13	(865,000)	(200,000)	(194,015)
Furniture and Equipment	13	(10,000)	0	(1,458)
Total Capital Expenditure		(4,452,130)	(1,961,456)	(1,724,613)
Net Cash from Capital Activities		(2,949,024)	(1,365,088)	(1,524,864)
Financing		-		
Proceeds from New Debentures	_	0	0	
Transfer from Reserves Repayment of Debentures	7 10	1,382,458	0 (23,560)	(23,561)
Transfer to Reserves	7	(63,588) (415,707)	(23,560)	(23,301)
Net Cash from Financing Activities	,	903,163	(23,560)	(23,561
			((,501
Net Operations, Capital and Financing		(1,412,495)	(937,798)	1,057,953
Opening Funding Surplus(Deficit)	3	1,412,495	1,412,495	1,386,714
Closing Funding Surplus(Deficit)	3	0	474,697	2,444,665

		STATEMENT OF C For th						
Capital Acquisitions		Note	YTD Actual New /Upgrade (a) \$	YTD Actual (Renewal Expenditure) (b) \$	YTD Actual Total (c) = (a)+(b) S	YTD Budget (d) \$	Annual Budget \$	Variance (d) - (c) \$
Land and Buildings		13	Ŷ 0	31,416	,416 31,416	88,000	305,000	56,58
Infrastructure Assets - Roa	ds	13		295,403	295,403	292,825	1,127,400	(2,578
Infrastructure Assets - Pub	lic Facilities	13	82,729	1,029,140	1,111,869	1,270,130	1,746,341	158,26
Infrastructure Assets - Foo	tpaths	13	0	0	0	0	50,000	
Infrastructure Assets - Drai	nage	13		0	0	0	40,000	
Infrastructure Assets - Stre	etscapes	13		38,280	38,280	12,501	278,389	(25,779
Heritage Assets		13		52,172	52,172	98,000	30,000	45,82
Plant and Equipment		13	98,681	95,334	194,015	200,000	865,000	5,98
Furniture and Equipment		13		1,458	1,458	0	10,000	(1,458
Capital Expenditure Totals	6		181,410	1,543,203	1,724,613	1,961,456	4,452,130	236,84
CAP	ITAL REVENU	E			CAPITAL	EXPENDITI	JRE	
				5,000 4,500 4,000 3,500 3,000 2,500 2,000 1,500 1,000 500 0				

			BER 2016									
	NOTEC		SHARK BAY									
		TO THE STATEMEN										
For the Period Ended 30 September 2016												
1.	SIGNIFICANT ACCOUNTI	NG POLICIES										
••												
(a)	Basis of Preparation											
. ,	This report has been prepa	red in accordance	e with applic	able Australian Ac	counting Standards							
	(as they apply to local gove	ernment and not-fo	or-profit entit	ies), Australian Ac	counting							
	Interpretations, other autho	rative pronouncer	nents of the	Australian Accour	ting Standards							
	Board, the Local Governme	ent Act 1995 and a	accompanyii	ng regulations. Ma	terial accounting							
	policies which have been a	dopted in the prep	paration of th	nis budget are pres	sented below and							
	have been consistently app	lied unless stated	otherwise.									
	Except for cash flow and ra	ate setting informa	tion, the rep	ort has also been	prepared on the							
	Except for cash flow and rate setting information, the report has also been prepared on the accrual basis and is based on historical costs, modified, where applicable, by the											
	measurement at fair value o				-							
	The Local Government R	eporting Entity										
	All Funds through which the		resources t	o carry on its func	tions have been							
	included in the financial sta	tements forming p	part of this b	udget.								
	In the process of reporting on the local government as a single unit, all transactions and											
	balances between those Funds (for example, loans and transfers between Funds) have been											
	eliminated.											
	All monies held in the Trust	Fund are exclude	d from the f	inancial statements	s. A separate							
	statement of those monies	appears at Note 1	6 to this bud	get document.								
(b)	Rounding Off Figures											
	All figures shown in this rep	port, other than a r	rate in the de	ollar, are rounded	to the nearest dollar.							
(c)	Rates, Grants, Donations											
	Rates, grants, donations ar				es when the local							
	government obtains control	over the assets c	omprising th	e contributions.								
	O sutual average as a ta a sucin											
	Control over assets acquire		tained at the		of the rating period							
	or, where earlier, upon rec	elpt of the rates.										
(d)	Goode and Services Tax											
(u)	Goods and Services Tax Revenues, expenses and a		ed not of th	e amount of CST	except where the							
	amount of GST incurred is	•			•							
	Receivables and payables	are stated inclusiv	e of GST re	ceivable or pavable	e. The net amount o							
	GST recoverable from, or p											
	statement of financial positi											
	Cash flows are presented o	on a gross basis. T	The GST cor	nponents of cash t	flows arising from							
	investing or financing activi											
	presented as operating cas											
	Superannuation											
(e)	Superannuation											

	26 OCTOBER 2016						
	SHIRE OF SHARK BAY NOTES TO THE STATEMENT OF FINANCIAL ACTIVITY For the Period Ended 30 September 2016						
1.	SIGNIFICANT ACCOUNTING POLICIES (Continued)						
(f)	Cash and Cash Equivalents						
	Cash and cash equivalents include cash on hand, cash at bank, deposits available on demand						
	with banks, other short term highly liquid investments that are readily convertible to known						
	amounts of cash and which are subject to an insignificant risk of changes in value and bank						
	overdrafts.						
	Bank overdrafts are shown as short term borrowings in current liabilities in the statement of						
	financial position. 1						
()	Trade and Other Dessivelies						
(g)	Trade and Other Receivables Trade and other receivables include amounts due from ratepayers for unpaid rates and service						
	charges and other amounts due from third parties for goods sold and services performed in the						
	ordinary course of business.						
	Receivables expected to be collected within 12 months of the end of the reporting period are						
	classified as current assets. All other receivables are classified as non-current assets.						
	Collectability of trade and other receivables is reviewed on an ongoing basis. Debts that are						
	known to be uncollectible are written off when identified. An allowance for doubtful debts is						
	raised when there is objective evidence that they will not be collectible.						
(h)							
(n)	Inventories General						
	Inventories are measured at the lower of cost and net realisable value.						
	Net realisable value is the estimated selling price in the ordinary course of business less the						
	estimated costs of completion and the estimated costs necessary to make the sale.						
	Land Held for Resale						
	Land held for development and sale is valued at the lower of cost and net realisable value. Cost						
	includes the cost of acquisition, development, borrowing costs and holding costs until						
	completion of development. Finance costs and holding charges incurred after development is						
	completed are expensed.						
	Gains and losses are recognised in profit or loss at the time of signing an unconditional						
	contract of sale if significant risks and rewards, and effective control over the land, are passed						
	on to the buyer at this point.						
	Land held for sale is classified as current execut where it is held as non-surrent based on						
	Land held for sale is classified as current except where it is held as non-current based on Council's intentions to release for sale.						
(i)	Fixed Assets						
	Each class of fixed assets within either property, plant and equipment or infrastructure, is						
	carried at cost or fair value as indicated less, where applicable, any accumulated depreciation						
	and impairment losses.						
	Mandatory Requirement to Revalue Non-Current Assets						

	26 OCTOBER 2016							
	SHIRE OF SHARK BAY							
	NOTES TO THE STATEMENT OF FINANCIAL ACTIVITY							
	For the Period Ended 30 September 2016							
1.	SIGNIFICANT ACCOUNTING POLICIES (Continued)							
(j)	Fixed Assets (Continued)							
	Land Under Control							
	In accordance with Local Government (Financial Management) Regulation 16(a), the Council							
	was required to include as an asset (by 30 June 2013), Crown Land operated by the local							
	government as a golf course, showground, racecourse or other sporting or recreational facility							
	of state or regional significance.							
	Upon initial recognition, these assets were recorded at cost in accordance with AASB 116.							
	They were then classified as Land and revalued along with other land in accordance with the							
	other policies detailed in this Note.							
	Whilst they were initially recorded at cost (being fair value at the date of acquisition (deemed							
	cost) as per AASB 116) they were revalued along with other items of Land and Buildings at							
	30 June 2014.							
	Initial Recognition and Measurement between Mandatory Revaluation Dates							
	All assets are initially recognised at cost and subsequently revalued in accordance with the							
	mandatory measurement framework detailed above.							
	In relation to this initial measurement, cost is determined as the fair value of the assets given							
	as consideration plus costs incidental to the acquisition. For assets acquired at no cost or for							
	nominal consideration, cost is determined as fair value at the date of acquisition. The cost of							
	non-current assets constructed by the Council includes the cost of all materials used in							
	construction, direct labour on the project and an appropriate proportion of variable and fixed							
	overheads.							
	Individual assets acquired between initial recognition and the next revaluation of the asset class							
	in accordance with the mandatory measurement framework detailed above, are carried at cost							
	less accumulated depreciation as management believes this approximates fair value. They will							
	be subject to subsequent revaluation of the next anniversary date in accordance with the							
	mandatory measurement framework.							

	26 OCTOBER 2016 SHIRE OF SHARK BAY NOTES TO THE STATEMENT OF FINANCIAL ACTIVITY							
	For the Period End	led 30 Sep	tember 2016					
		N		_				
1.	SIGNIFICANT ACCOUNTING POLICIES (Continued	,		_				
/:\	Eived Accets (Continued)							
0)	Fixed Assets (Continued)							
	Revaluation							
	Increases in the carrying amount arising on re	valuation	of assets are cred	ited to a	revaluation			
	surplus in equity. Decreases that offset previous increases of the same asset are recognised							
	against revaluation surplus directly in equity. All other decreases are recognised in profit or los							
	Transitional Arrangement							
	During the time it takes to transition the carryin	ng value of	non-current asse	ts from	the cost			
	approach to the fair value approach, the Council may still be utilising both methods across							
	differing asset classes.							
	Those assets carried at cost will be carried in a	accordanc	e with the policy of	detailed	in the			
	Initial Recognition section as detailed above.							
	Those assets carried at fair value will be carrie	d in accor	dance with the Re	evaluati	on			
	Methodology section as detailed above.							
	Land Under Roads							
	In Western Australia, all land under roads is C	rown land,	the responsibility	for mar	haging whic			
	is vested in the local government.							
	Effective as at 1 July 2008, Council elected not to recognise any value for land under roads							
	acquired on or before 30 June 2008. This accords with the treatment available in Australian							
	Accounting Standard AASB 1051 Land Under Roads and the fact Local Government (Financia							
	Management) Regulation 16(a)(i) prohibits local governments from recognising such land as a							
	asset.							
	In respect of land under roads acquired on or	after 1 Jul	y 2008, as detaile	d above	e, Local			
	Government (Financial Management) Regulation	on 16(a)(i)	prohibits local go	vernmer	nts from			
	recognising such land as an asset.							
					-			
	Whilst such treatment is inconsistent with the requirements of AASB 1051, Local Government							
		(Financial Management) Regulation 4(2) provides, in the event of such an inconsistency, the						
	Local Government (Financial Management) Regulations prevail.							
	Concernantly, any land under reade cognized	on or offer	1 July 2009 is n	nt in alua				
	Consequently, any land under roads acquired of the Council.	on or after	1 July 2008 IS N		ied as an as			
	Depreciation							
	Depreciation The depreciable execute of all fixed exects including buildings but evaluating freehold land, are							
	The depreciable amount of all fixed assets including buildings but excluding freehold land, are depreciated on a straight-line basis over the individual asset's useful life from the time the asset							
	depreciated on a straight-line basis over the in-	dividual ac	sat's usaful lifa fra	nm tha t				
	depreciated on a straight-line basis over the ind is held ready for use. Leasehold improvements							

	SHIRE OF SHARK BAY NOTES TO THE STATEMENT OF FINANCIAL ACTIVITY										
	NC		-								
		For the Period E	nded SU Sep								
1.	SIGNIFICANT ACCOUNTING	POLICIES (Continu	ed)								
(j)	Fixed Assets (Continued)										
	Moler depression periods upod for each along of depressions										
	Major depreciation periods used for each class of depreciable asset are:										
	Buildings			10	to 50 years						
	Furniture and Equipment				to 10 years						
	Plant and Equipment				to 10 years						
	Heritage			25 1	to 100 years						
	Sealed Roads and Streets										
	- Subgrade			Not	Depreciated						
	- Pavement			80 1	to 100 years						
	- Seal	Bituminous Seals		15	to 22 years						
		Asphalt Surfaces			30 years						
	Formed Roads (Unsealed)										
	- Subgrade			Not	Depreciated						
	- Pavement				18 years						
	Footpaths			40	to 80 years						
	Drainage Systems										
	- Drains and Kerbs				to 60 years						
	- Culverts			60 years							
	- Pipes				80 years						
	- Pits				60 years						
	The assets residual values	and useful lives ar	e reviewed	and adjusted if an	propriate at the en						
	of each reporting period.										
	An asset's carrying amount is written down immediately to its recoverable amount if the asset's										
	carrying amount is greater than its estimated recoverable amount.										
	Gains and losses on disposals are determined by comparing proceeds with the carrying amount. These gains and losses are included in profit or loss in the period which they arise.										
	anount. mese gains and it										
	When revalued assets are	sold, amounts incl	uded in the	revaluation surplu	s relating to that						
	asset are transferred to ret	ained surplus.									
	Capitalisation Threshold										
	Expenditure on items of eq	uinment under \$5	000 is not c	anitalised Rather	it is recorded on a						
	asset inventory listing.										
	accet inventory noung.										
(k)	Fair Value of Assets and	Liabilities									
	When performing a revalua	ation, the Council	uses a mix c	f both independer	nt and management						
	valuations using the following										
	Fair Value is the price that	Council would red	eive to sell t	he asset or would	have to pay to						
	transfer a liability, in an oro										

		26 OCTO	BER 2016		
		SHIRE	OF SHARK B	AY	
	NC	TES TO THE STATE	MENT OF FIN	ANCIAL ACTIVITY	
		For the Period E	nded 30 Sept	tember 2016	
1.	SIGNIFICANT ACCOUNTING	POLICIES (Continue	ed)		
(k)	Fair Value of Assets and	Liabilities (Contir	nued)		
			•		
	As fair value is a market-ba				
	information is used to deter		•		• •
	regard to the characteristic	•			
	in an active market are dete				
	techniques maximise, to the	e extent possible, t	ne use of or	oservable market d	ata.
		leat information in			
	To the extent possible, man				
	asset (i.e. the market with t	-		-	
	absence of such a market,		-		-
	the reporting period (ie the				
	taking into account transac	tion costs and trar	isport cosis)	•	
	For non financial accosts, th	o fair value moas	iromont alco	takas into accour	a markat
	For non-financial assets, the participant's ability to use the table				
	participant s ability to use the	•			
		le asser in its nigi	lest and bes	1 056.	
	Fair Value Hierarchy				
	AASB 13 requires the disc	locure of fair value	information	by lovel of the fair	yalue bierarchy
	which categorises fair value				
	level that an input that is sig				
				an be categorised	
	Level 1				
	Measurements based on qu	loted prices (unac	liusted) in a	ctive markets for ic	lentical assets or
	liabilities that the entity can				
	,				
	Level 2				
	Measurements based on in	puts other than qu	oted prices	included in Level 1	that are observable
	for the asset or liability, eith	ner directly or indi	rectly.		
		,			
	Level 3				
	Measurements based on ur	nobservable inputs	for the asse	et or liability.	
		•		,	
	The fair values of assets an	nd liabilities that ar	e not traded	in an active marke	et are determined
	using one or more valuation				
	possible, the use of observ				
	value are observable, the a		•		
	are not based on observab				
		,			
	Valuation techniques				
	The Council selects a valua	tion technique that	it is appropri	ate in the circums	tances and for
	which sufficient data is ava				
	data primarily depends on				
	The valuation techniques se	•			
	following valuation approac				
	is an and a second second				
	Market approach				
	Valuation techniques that u	se prices and othe	er relevant ir	formation denerat	ed by market
	transactions for identical or	•		genoral	

	SHIRE OF SHARK BAY NOTES TO THE STATEMENT OF FINANCIAL ACTIVITY												
1.	For the Period Ended 30 September 2016												
	. SIGNIFICANT ACCOUNTING POLICIES (Continued)												
(k)	Fair Value of Assets and Liabilities (Continued)												
	Income approach												
	Valuation techniques that convert estimated future cash flows or income and expenses into a												
	single discounted present value.												
	Cost approach												
	Valuation techniques that reflect the current replacement cost of an asset at its current servic												
	capacity.												
	Each valuation technique requires inputs that reflect the assumptions that buyers and sellers												
	would use when pricing the asset or liability, including assumptions about risks. When												
	selecting a valuation technique, the Council gives priority to those techniques that maximise												
	the use of observable inputs and minimise the use of unobservable inputs. Inputs that are												
	developed using market data (such as publicly available information on actual transactions) a												
	reflect the assumptions that buyers and sellers would generally use when pricing the asset or												
	liability and considered observable, whereas inputs for which market data is not available and												
	therefore are developed using the best information available about such assumptions are												
	considered unobservable.												
	As detailed above, the mandatory measurement framework imposed by the Local Government												
	(Financial Management) Regulations requires, as a minimum, all assets carried at a revalued												
	amount to be revalued at least every 3 years.												
(I)	Financial Instruments												
	Initial Recognition and Measurement												
	Financial assets and financial liabilities are recognised when the Council becomes a party to												
	the contractual provisions to the instrument. For financial assets, this is equivalent to the date												
	that the Council commits itself to either the purchase or sale of the asset (ie trade date												
	accounting is adopted).												
	Financial instruments are initially measured at fair value plus transaction costs, except where												
	Financial instruments are initially measured at fair value plus transaction costs, except where												
	the instrument is classified 'at fair value through profit or loss', in which case transaction cost are expensed to profit or loss immediately.												
	Classification and Subsequent Measurement												
	Financial instruments are subsequently measured at fair value, amortised cost using the												
	effective interest rate method, or cost.												
	Amortised cost is calculated as:												
	(a) the amount in which the financial asset or financial liability is measured at initial												
	(a) the amount in which the financial asset or financial liability is measured at initial												
	 (a) the amount in which the financial asset or financial liability is measured at initial recognition; 												

	26 OC1	OBER 2016	6							
	SHI	RE OF SHARK I	BAY							
	NOTES TO THE STA	TEMENT OF FI	NANCIAL ACTIVITY	Y						
	For the Period	d Ended 30 Sep	otember 2016							
1.	SIGNIFICANT ACCOUNTING POLICIES	(Continued)								
71)	Financial Instruments (Continued)									
(7										
	The effective interest method is used to all	ocate interest	income or interes	st expense over the						
	relevant period and is equivalent to the rate	e that discount	ts estimated future	e cash payments or						
	receipts (including fees, transaction costs	and other pre	miums or discour	nts) through the						
	expected life (or when this cannot be relial	bly predicted,	the contractual te	rm) of the financial						
	instrument to the net carrying amount of the	ne financial as	set or financial lia	bility. Revisions to						
	expected future net cash flows will necessi	tate an adjusti	ment to the carryi	ng value with a						
	consequential recognition of an income or	expense in p	rofit or loss.							
	(i) Financial assets at fair value through									
	Financial assets are classified at "fair v	• •		•						
	trading for the purpose of short term pr		-							
	current assets. Such assets are subset		red at fair value v	with changes in						
	carrying amount being included in prof	it or loss.								
	(ii) Loans and receivables									
	Loans and receivables are non-derivative financial assets with fixed or determinable									
	payments that are not quoted in an act			y measured at						
	amortised cost. Gains or losses are recognised in profit or loss.									
	Loans and receivables are included in current assets where they are expected to mature									
	Loans and receivables are included in current assets where they are expected to mature within 12 months after the end of the reporting period.									
			۸ .							
	(iii) Held-to-maturity investments									
	Held-to-maturity investments are non-d	erivative finan	cial assets with fix	ked maturities and						
	fixed or determinable payments that the									
	and ability to hold to maturity. They are		-	•						
	losses are recognised in profit or loss.									
	Held-to-maturity investments are includ	ed in current a	assets where they	v are expected to						
	mature within 12 months after the end of	of the reporting	g period. All other	investments are						
	classified as non-current.									
	(iv) Available-for-sale financial assets									
	Available-for-sale financial assets are non-derivative financial assets that are either not suital									
	to be classified into other categories of financial assets due to their nature, or they are									
	designated as such by management. They comprise investments in the equity of other entitie									
	where there is neither a fixed maturity	nor fixed or de	eterminable payme	ents.						
	They are subsequently measured at fail		-	· · · · ·						
	losses) recognised in other compreher									
	financial asset is derecognised, the cu									
	recognised in other comprehensive inc	ome is reclas	sified into profit of	r Ioss.						
		مماريط محانية	work opposite and the							
	Available-for-sale financial assets are i									
	Available-for-sale financial assets are i be sold within 12 months after the end	of the reportin								
	Available-for-sale financial assets are i	of the reportin								
	Available-for-sale financial assets are i be sold within 12 months after the end financial assets are classified as non-c	of the reportin								
	Available-for-sale financial assets are i be sold within 12 months after the end	of the reportin urrent.	g period. All othe	r available for sale						

	SHIRE OF SHARK BAY										
4	NOTES TO THE STATEMENT OF FINANCIAL ACTIVITY										
	For the Period Ended 30 September 2016										
1.	SIGNIFICANT ACCOUNTING POLICIES (Continued)										
(I)	Financial Instruments (Continued)										
()											
	Impairment										
	A financial asset is deemed to be impaired if, and only if, there is objective evidence of impairme										
	as a result of one or more events (a "loss event") having occurred, which has an impact on the										
	estimated future cash flows of the financial asset(s).										
	In the case of available-for-sale financial assets, a significant or prolonged decline in the market										
	value of the instrument is considered a loss event. Impairment losses are recognised in profit or										
	loss immediately. Also, any cumulative decline in fair value previously recognised in other										
	comprehensive income is reclassified to profit or loss at this point.										
	In the case of financial assets carried at amortised cost, loss events may include: indications tha										
	the debtors or a group of debtors are experiencing significant financial difficulty, default or										
	delinquency in interest or principal payments; indications that they will enter bankruptcy or other										
	financial reorganisation; and changes in arrears or economic conditions that correlate with										
	defaults.										
	For financial assets carried at amortised cost (including loans and receivables), a separate										
	allowance account is used to reduce the carrying amount of financial assets impaired by credit										
	losses. After having taken all possible measures of recovery, if management establishes that the										
	carrying amount cannot be recovered by any means, at that point the written-off amounts are										
	charged to the allowance account or the carrying amount of impaired financial assets is reduced										
	directly if no impairment amount was previously recognised in the allowance account.										
	Derecognition										
	Financial assets are derecognised where the contractual rights for receipt of cash flows expire of										
	the asset is transferred to another party, whereby the Council no longer has any significant										
	continual involvement in the risks and benefits associated with the asset.										
	Financial liabilities are derecognised where the related obligations are discharged, cancelled or										
	expired. The difference between the carrying amount of the financial liability extinguished or										
	transferred to another party and the fair value of the consideration paid, including the transfer of										
	non-cash assets or liabilities assumed, is recognised in profit or loss.										
m)	Impairment of Assets										
	In accordance with Australian Accounting Standards the Council's assets, other than inventories										
	are assessed at each reporting date to determine whether there is any indication they may be										
	impaired.										
	Where such an indication exists, an impairment test is carried out on the asset by comparing the										
	recoverable amount of the asset, being the higher of the asset's fair value less costs to sell and										
	value in use, to the asset's carrying amount.										
	Any excess of the asset's carrying amount over its recoverable amount is recognised immediated										
	in profit or loss, unless the asset is carried at a revalued amount in accordance with another										
	standard (e.g. AASB 116) whereby any impairment loss of a revaluation decrease in accordance										

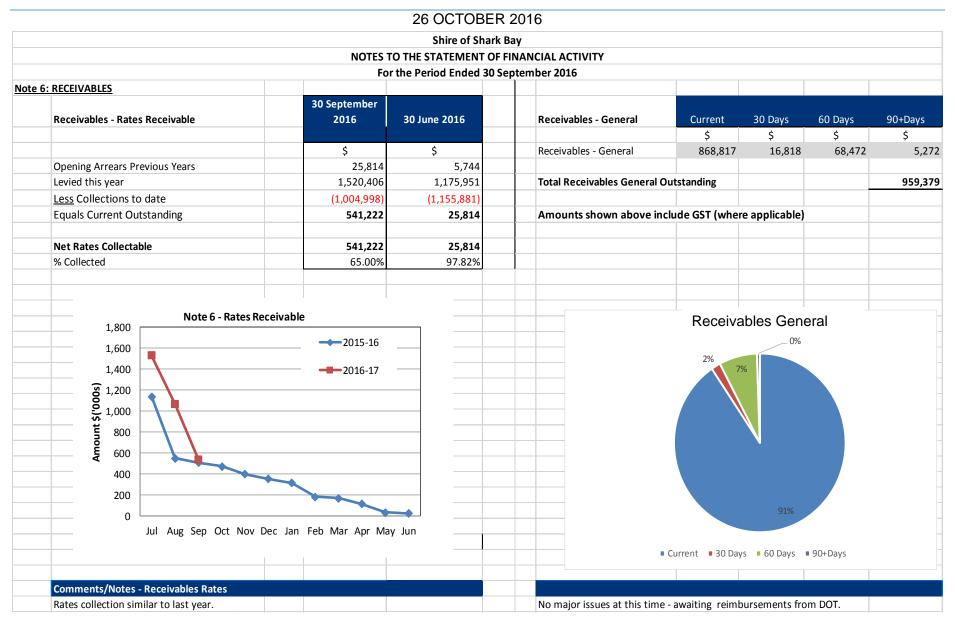
	26 OCTOBER 2016										
	SHIRE OF SHARK BAY										
	NOTES TO THE STATEMENT OF FINANCIAL ACTIVITY										
	For the Period Ended 30 September 2016										
1.	SIGNIFICANT ACCOUNTING POLICIES (Continued)										
(m)	Impairment of Assets (Continued)										
	For non-cash generating assets such as roads, drains, public buildings and the like, value in use										
	is represented by the depreciated replacement cost of the asset.										
(n)	Trade and Other Payables										
	Trade and other payables represent liabilities for goods and services provided to the Council										
	prior to the end of the financial year that are unpaid and arise when the Council becomes obliged										
	to make future payments in respect of the purchase of these goods and services. The amounts										
	are unsecured, are recognised as a current liability and are normally paid within 30 days of										
	recognition.										
(o)	Employee Benefits										
	Short-Term Employee Benefits										
	Provision is made for the Council's obligations for short-term employee benefits. Short-term										
	employee benefits are benefits (other than termination benefits) that are expected to be settled										
	wholly before 12 months after the end of the annual reporting period in which the employees										
	render the related service, including wages, salaries and sick leave. Short-term employee										
	benefits are measured at the (undiscounted) amounts expected to be paid when the obligation is										
	settled.										
	The Council's obligations for short-term employee benefits such as wages, salaries and sick										
	leave are recognised as a part of current trade and other payables in the statement of financial										
	position. The Council's obligations for employees' annual leave and long service leave										
	entitlements are recognised as provisions in the statement of financial position.										
	Other Long-Term Employee Benefits										
	Provision is made for employees' long service leave and annual leave entitlements not expected to										
	be settled wholly within 12 months after the end of the annual reporting period in which the										
	employees render the related service. Other long-term employee benefits are measured at the										
	present value of the expected future payments to be made to employees. Expected future										
	payments incorporate anticipated future wage and salary levels, durations or service and										
	employee departures and are discounted at rates determined by reference to market yields at the										
	end of the reporting period on government bonds that have maturity dates that approximate the										
	terms of the obligations. Any remeasurements for changes in assumptions of obligations for other										
	long-term employee benefits are recognised in profit or loss in the periods in which the changes										
	OCCUR.										
	The Council's obligations for long term employee benefits are presented as non-everythese interest										
	The Council's obligations for long-term employee benefits are presented as non-current provisions										
	in its statement of financial position, except where the Council does not have an unconditional right to defer softlement for at least 12 menths after the end of the reporting period, in which case the										
	to defer settlement for at least 12 months after the end of the reporting period, in which case the										
	obligations are presented as current provisions.										

	SHIRE OF SHARK BAY										
	NOTES TO THE STATEMENT OF FINANCIAL ACTIVITY										
	For the Period Ended 30 September 2016										
1.	SIGNIFICANT ACCOUNTING POLICIE	S (Continued)									
(p)	Borrowing Costs										
	Borrowing costs are recognised as an e	xpense when inc	urred except w	here they	are directly						
	attributable to the acquisition, construction	on or production	of a qualifying	asset. W	nere this is the						
	case, they are capitalised as part of the	cost of the partic	cular asset until	such time	as the asset						
	substantially ready for its intended use of	or sale.									
(q)	Provisions										
	Provisions are recognised when the Cou	uncil has a legal	or constructive	obligation,	as a result of						
	past events, for which it is probable that	an outflow of eco	onomic benefits	s will result	and that outfle						
	can be reliably measured.										
			· · ·		a 18 e						
	Provisions are measured using the best	estimate of the a	amounts require	d to settle	the obligation						
	the end of the reporting period.										
(r)	Current and Non-Current Classification	on									
(•)											
	In the determination of whether an asset	or liability is cur	rent or non-cur	rent, cons	ideration is gi						
	to the time when each asset or liability is expected to be settled. The asset or liability is classified										
	as current if it is expected to be settled w	vithin the next 12	months, being	the Counc	il's operationa						
	cycle. In the case of liabilities where the	Council does no	ot have the unco	onditional i	ight to defer						
	settlement beyond 12 months, such as v	ested long servic	e leave, the lial	oility is cla	ssified as						
	current even if not expected to be settled	d within the next	12 months. Inv	entories he	eld for trading						
	are classified as current even if not expe	ected to be realis	ed in the next 1	2 months	except for lan						

		Chir	o of Shark	Pav	
			e of Shark	-	
				IAL VARIANCES eptember 2016	
				eptember 2010	
Note 2: EXPLANATION OF MATERIAL V	ARIANCES				
Reporting Program	Var. \$ 💌	Var. % 🗾	Var. 💌	Timing/ Permanent	Explanation of Variance
Operating Revenues	\$	%			
Governance	8,532	0.0%		Permanent	Insurance reimbursment received.
		(_	_	Variance due to reversal of prepaid rates from
General Purpose Funding - Rates	(18,459)	(1.5%)	•	Permanent	2015/16.
General Purpose Funding - Other	2,283	0.5%		Timing	No reporting variance.
Law, Order and Public Safety	(6,882)	(57.8%)	▼	Permanent	1st quarter Grant for SES prepaid in June 16.
Health	245	32.7%		Timing	Increase due to Itinerant food vendors licence
Housing	(95)	(0.4%)	▼	Timing	No reporting variance.
Community Amenities	(1,910)	(0.9%)	▼	Timing	No reporting variance.
Recreation and Culture	55,674	37.4%		Timing	Increase in Discovery Centre sales.
Transport	326,125	10.5%		Timing	Foreshore Grant for DOT area received.
				_	Grants for 1616 Celebrations yet to be
Economic Services	(31,308)	(5.4%)	▼	Timing	received.
Other Property and Services	10,457	123.0%		Permanent	Increase in refunds income.
Operating Expense					Loss salarias and wages avaanditure at this
Covernance	10.083	(10 50()		Timing	Less salaries and wages expenditure at this
Governance	19,983	(18.5%)		Timing	time.
General Purpose Funding	1,096 795	(3.4%)		Timing	No reportable variance.
Law, Order and Public Safety	795	(0.9%)	-	Timing	No reportable variance. Consultant expenses higher than expected at
Health	(7,987)	128.7%	▼	Timing	this time.
Housing	11,581	(22.9%)		Timing	Less pensioner house maintenance untaken.
Community Amenities	31,008	(18.7%)		Timing	Planning project yet to commence.
					Maintenance for Cape Inscription, Foreshore
			_		shades and increase in merchandise for 1616
Recreation and Culture	(60,046)	12.0%		Permanent	celebration.
Transport	1,825,648	(43.6%)		Timing	DOT area project progressing.
			_		Expenditure due to preparation of 1616
Economic Services	(31,589)	4.8%	V	Timing	celebrations.
					Overall under expenditure in overheads, plant
Other Property and Services	2,333	(12.3%)		Timing	and refunds expenditure.
Capital Revenues					
Grants Subsidios and Contributions	(206 610)	(73.3%)	•	Timing	Forochoro Povitalization grant vot to received
Grants, Subsidies and Contributions Proceeds from Disposal of Assets	(396,619) 0	0.0%	•	Timing	Foreshore Revitalisation grant yet to received No reportable variance.
Proceeds from Disposal of Assets	0	0.0%	-	Timing	No reportable variance.
Capital Expenses					
Land and Buildings	56,584	64.3%	A	Timing	Some projects are yet to commence.
Infrastructure - Roads	(2,578)	(0.9%)	▼	Timing	No reportable variance.
Infrastructure - Public Facilities	158,261	12.5%	A	Timing	Less expenditure on Foreshore Project.
Infrastructure - Footpaths	0	0.0%		Timing	No reportable variance.
Infrastructure - Drainage	0	0.0%		Timing	No reportable variance.
Infrastructure - Streetscapes	(25,779)	(206.2%)		Timing	Expenditure on Info Bay signage commenced.
					Old Jail and Stables and museum lighting
Heritage Assets	45,828	46.8%	▼	Timing	project progressing.
Plant and Equipment	5,985	3.0%		Timing	Plant replacement program progressing.
Furniture and Equipment	(1,458)	0.0%	▼	Timing	No reportable variance.
ria anala a					
Financing Loan Principal	(1)	(0.0%)	▼	Timing	No reportable variance.
EVOLUTI HILLIVAL	(1)	(0.070)	•	i i i i i i i i i i i i i i i i i i i	No reportable variance.

				2	26 OC	TOBE	ER 20	16					
					Shir	e of Sha	ark Bay						
			NOTES	то тн	E STATE	EMENT (of fin <i>i</i>	ANCIAL A	στινιτ	1			
			F	or the l	Period F	Inded 3	0 Septe	ember 20	16				
te 3: NET CUI	RRENT FUN	DING PO	OSITION										
									Positive	=Surplus	Negativ	e=Deficit)	
										Curpius	(regutir		
						٢	lote	30 Septo 201		30th Jun	e 2016	30 Sept 201	
								\$		\$		\$	
Current A	ssets												
Cash Unre	stricted						4	2,5	94,026	5,2	204,530	8,	187,3
Cash Restr	icted						4	1,9	55,268	1,9	955,268	2,	054,6
Receivable	es - Rates						6	5	58,642		32,321		508,9
Receivable	s -Other						6	98	31,967		687,966		217,6
Interest /	ATO Receiva	able							10,916		8,541		14,0
Inventorie									90,159		190,158		110,3
									90,978		078,784	1	093,0
Less: Curr	ent Liabiliti	es											
Payables								(99	93,944)	(1,3	39,701)	(1	.63,39
Provisions								(19	7,101)	(1	97,101)	(2	26,94
Royalties f	or Regions	Funding	5					(70	0,000)	(3,2	00,000)	(5,7	00,00
								(1,89	91,045)	(4,7	36,802)	(6,0	90,34
Less: Cash	Reserves						7	(1,95	5,268)	(1,9	55,268)	(2,0)54,66
Net Curre	nt Funding	Position)					2,4	44,665	1,:	386,714	2,	948,0
			Note	3 - Licu	uidity O	ver the \	/ear					1	
_	9,000												
_	8,000							20	15-16				
(s)								→ 20	16-17			Χ	_
Amount \$ ('000s)	7,000							— 20	14-15				
\$	6,000							20	14 15			-	
<u> </u>	5,000												
D													
An An	4,000												
_	3,000												
	2,000			×		-							
-											•		_
	1,000												
	0		Δ	C	0	Nett	D		F eb	Mari			
		Jul	Aug	Sep	Oct	Nov	Dec	Jan	Feb	Mar A	Apr M	1ay Jun	-
mments - Ne													

			Shire of S					
			TO THE STATEMEN					
		F(or the Period Ended	30 September 2	2016			
Not	e 4: CASH AND INVESTMENTS							
		Interest Rate	Unrestricted \$	Restricted \$	Trust \$	Total Amount \$	Institution	Maturity Date
(a)	Cash Deposits							
	Municipal Bank Account	0.10%	147,323			147,323	Bankwest	At Call
	Reserve Bank Account	0.00%		55,268	r	55,268	Bankwest	At Call
	Telenet Saver	1.10%	1,634,536			1,634,536	Bankwest	At Call
	Trust Bank Account	0.00%			9,806	9,806	Bankwest	At Call
	Cash On Hand		800			800		On Hand
(b)	Term Deposits							
	WATC Grant Funding	1.45%	811,367			811,367	WATC	At Call
	Reserve Investment	2.50%		1,900,000		1,900,000	Bankwest	Sept 2016
	Total		2,594,026	1,955,268	9,806	4,559,100		
Con	nments/Notes - Investments							



			26 OC I	OBER 201	16					
				of Shark Bay						
			S TO THE STATEN							
		l l	For the Period En	ded 30 Septem	ber 2016					
Note 7: Cash Backed Reserve										
Vote 7. Cash Backett Reserve										
2016-17		2016/17 Budget	Actual Interest	2016/17 Budget Transfers In	Actual Transfers In	2016/17 Budget Transfers Out	Actual Transfers Out	Transfer out	Budget Closing	Actual YTD
Name	Opening Balance \$	Interest Earned	Earned \$	(+) \$	(+) \$	(-) \$	(-) \$	Reference	Balance \$	Closing Balance \$
nfrastructure Reserve	,302,197	ې 15,000	Ş	ې 0	Ş	\$ (712,734)	Ş		ې 604,463	ې 1,302,19
Pensioner Unit Maintenance Reserve	1,302,197	,		72		(/12,/34)			10,332	10,160
Recreation Facility Replacement/Upgrade Res.	366,294	6,400		/2		(5,530)			367,164	366,29
Plant Replacement Reserve	140,462	4,000		18,183		(3,330)			162,645	140,462
Leave Reserve	87,921	2,100		10,623		0			100,644	87,922
Monkey Mia Jetty Reserve	20,627	400		146		0			21,173	20,62
Shared Fire Fighting System Reserve	27,607	540		195		0			28,342	27,60
	1,955,268	28,540	0	29,219	0	(718,264)	0		1,294,763	1,955,26
Note	7 - Year To Date Rese	erve Balance to Er	nd of Year Estima	te						
	7 - Year To Date Rese	erve Balance to Er	nd of Year Estima	te						
1,400,000	7 - Year To Date Rese	erve Balance to Er	nd of Year Estima	ite			Actual YT	D Closing Balan	ce	
1,400,000	7 - Year To Date Rese	erve Balance to Er	nd of Year Estima	ite				D Closing Balan	ce	
Note 1,400,000 1,200,000 1,000,000 800,000	7 - Year To Date Rese	erve Balance to Er	nd of Year Estima	ite				-	ce	
1,400,000 1,200,000 1,000,000	7 - Year To Date Rese	erve Balance to Er	nd of Year Estima	ite				-	ce	
1,400,000 1,200,000 1,000,000 800,000	7 - Year To Date Rese	erve Balance to Er	nd of Year Estima	te				-	ce	
1,400,000 1,200,000 1,000,000 800,000 600,000	7 - Year To Date Rese	erve Balance to Er	nd of Year Estima	te				-	ce	
1,400,000 1,200,000 1,000,000 800,000 600,000 400,000 200,000	7 - Year To Date Rese	erve Balance to Er	nd of Year Estima	te				-	ce	
1,400,000 1,200,000 1,000,000 800,000 600,000 400,000 200,000 0 Infrastructure Reserve	ensioner Unit	Prve Balance to En Recreation Faci eplacement/Upgra	lity Plant Rep	ite	e Leave R	eserve Mc		Closing Balance		
1,400,000 1,200,000 1,000,000 800,000 600,000 400,000 200,000 0 Infrastructure Reserve	ensioner Unit	Recreation Faci	lity Plant Rep		e Leave R	eserve Mc	Budget C	Closing Balance	Fire Fighting Sy	/stem
1,400,000 1,200,000 1,000,000 800,000 600,000 400,000 200,000 0 Infrastructure Reserve	ensioner Unit	Recreation Faci	lity Plant Rep		e Leave R	eserve Mc	Budget C	Closing Balance	Fire Fighting Sy	/stem

		OCTOBER 201			
Ν		Shire of Shark Bay FATEMENT OF FINANCI			
		od Ended 30 Septemb			
Note 7a: Cash Backed Reserve Detail					
2016-17	Opening		Transfers In	Transfers Out	
Name	Balance	Source of Funds	(+)	(-)	Closing Balance
Infrastructure Deserve	\$ 1,302,197		\$	\$	\$
Infrastructure Reserve	1,302,197	Investment	15,000		
Transfer of funds		General Revenue	66,667		
Foreshore project				216,458	
Jinker Admin Office Carpark				200,000 20,000	
Staff Housing				40,000	
Overlander Solar Relocation				10,000	
Museum Lighting				80,000	
Footpath Upgrades				50,000 40,000	
Drainage Upgrades Abultion Depot				10,000	
Information Signage				50,000	
Shade Shelters Eastern Foreshore				15,000	
Denham Hall				30,000	
SBDC Emergency Power				5,000	
Town Oval Bore 14-15 CFWD				40,000	
Town Oval Toilets Old Jail and Stables 14-15 CFWD				50,000 30,000	
Info Signage - extra approved Aug meeting				20,000	
	1,302,197		81,667	906,458	477,406
Pensioner Unit Maintenance Reserve	10,160	Investment	100		
Transfer of Funds		General Revenue	10,500		
Upgrade to Units	10,160		10,600	20,000 20,000	760
Recreation Facility Replacement/Upgrade Res.	366,294	Investment	6,400		
			-,		
Childcare Centre Softfall				25,000	
Recreation Centre 3 Phase Power				5,000	
Rectification Works Rec Centre Cricket Practice Nets				20,000 6,000	
Recreation Centre Signage				20,000	
	366,294		6,400	76,000	296,694
Plant Replacement Reserve	140,462				
Interest	1.0,101	Investment	4,000		
Depreciation		General Funds	300,000		
Camp Upgrades				85,000	
Major Plant items Prime Mover				20,000 215,000	
Works Manager- Dual Cab Ute				27,000	
Town Supervisor- Dual Cab Ute				28,000	
Town- Single Cab Ute				25,000	
	140.463		204.000	400.000	44.452
	140,462		304,000	400,000	44,462
Leave Reserve	87,921				
Interest		Investment	2,100		
Transfer of Funds		General Funds	10,000		
LSL Taken					
	87,921		12,100	0	100,021
Nonkey Mia Jetty Reserve	20,627				
nterest	20,627	Investment	400 400	0	21,027
	20,027				22,027
Shared Fire Fighting System Reserve	27,607	Investment	E 40		
nterest	27,607	Investment	540 540	0	28,147
Total	\$1,955,268		\$415,707	\$1,402,458	\$968,517

				26 OCTOBER 20 ²	16		
				Shire of Shark Bay			
			NOTES TO TH	HE STATEMENT OF FINANCIAL	ACTIVITY		
			For the	Period Ended 30 September 2	016		
Note 8 CAP	ITAL DISPOSALS	5					
						Original Budget	
Ac	tual YTD Profit/	(Loss) of Asset Dis	sposal			YTD 30 09 2016	
Cost	Accum Depr	Proceeds	Profit (Loss)		Annual Budget Profit/(Loss)	Actual Profit/(Loss)	Variance
\$	\$	\$	\$	Plant and Equipment	\$	\$	\$
				Transport			
0	0	0	0	Primemover Powerstar	0	0	(
43,000	(1,019)	30,000	(11,981)	Ute -Hilux 4x4	(3,718)	(11,981)	(8,263
34,000	(509)	25,062	(8,429)	Ute -Dual Cab	(3,035)	(8,429)	(5,394
0	0	0	0	Ute- Ford Ranger	3,410	0	(3,410
					0		
77,000	(1,528)	55,062	(20,410)		(3,343)	(20,410)	(17,067
ommonte	- Capital Dispos	al/Replacements					
Johnnents		al Replacements					
lant Repla	cement progran	n just commencin	g				

Shire of Shark Bay NOTES TO THE STATEMENT OF FINANCIAL ACTIVITY For the Period Ended 30 September 2016											
Note 9: RATING INFORMATION	Rate in \$	Number of Properties	Rateable Value \$	Rate Revenue \$	Interim Rates \$	Back Rates \$	Total Revenue \$	2016/17 Budget Rate Revenue Ś	2016/17 Budget Interim Rate \$	2016/17 Budget Back Rate Ś	2016/17 Budge Total Revenue Ś
Differential General Rate	0.000040	200	2 505 4 45	222.001	(604)	(722)					
GRV Rateable Property	0.092319	299	3,595,145	322,891	(681)	(723)	321,486	331,900			331,90
GRV Vacant	0.092319	18	345,894	28,041			28,041	31,933			31,93
GRV - Commercial	0.094872	43	2,041,029	191,231		-	191,231	193,637			193,63
GRV - Industrial/Residential	0.102160	44	610,127	61,093			61,093	62,331			62,33
GRV Industrial /Residential Vacant	0.092315	2	17,100	(474)			-474	1,579			1,57
GRV Rural Commercial	0.095949	5	304,200	29,188			29,188	29,188			29,18
GRV Resort	0.101279	2	1,112,800	112,703			112,703	112,700			112,70
UV General	0.190448	6	739,348	219,156	(219,156	140,807			140,80
UV Mining	0.259757	1	21,367	4,579	(4,579)		0	5,550			5,55
UV Pastoral	0.130428	12	654,760	85,399			85,399	85,399			85,39
UV Exploration	0.249757	9	581,262	148,786	(5.200)	(722)	148,786	145,174			145,17
Sub-Totals		441	10,023,032	1,202,593	(5,260)	(723)	1,196,609	1,140,198	0	0	1,140,19
Minimum Payment											
GRV Rateable Property	800.00	67		53,600			53,600	53,600			53,60
GRV Vacant	800.00	85		68,000			68,000	68,000			68,00
GRV - Commercial	800.00	26		20,800			20,800	20,800			20,80
GRV - Industrial/Residential	800.00	4		3,200			3,200	3,200			3,20
GRV Industrial /Residential Vacant	500.00	1		0			0	500			50
Rural Commercial	800.00	0		0			0	0			
GRV Resort	800.00	0		0			0	0			
UV General	835.00	5		4175			4,175	4,175			4,17
UV Mining	835.00	1		835			835	835			83
UV Pastoral	835.00	0		0			0	0			
UV Exploration	835.00	1		0			0	835			83
Sub-Totals		190	0	5,010			150,610	151,945	L		151,94
Concessions							(174,515)				(98,36)
Amount from General Rates							1,172,704				1,193,78
Specified Area Rates							38,468				38,47
Totals							1,211,172				1,232,25
Comments - Rating Information The variance between the budget and											

			Shire	of Shark Bay							
		NOTES TO		IENT OF FINAN	ICIAL ACTIVIT	ſY					
For the Period Ended 30 September 2016											
10. INFORMATION ON BORROW	WINGS										
(a) Debenture Repayments											
	Principal	New	Prin	ncipal	Princ	cipal	Interest Repayments				
	1-Jul-16	Loans		yments	Outsta						
			2016/17	2016/17	2016/17	2016/17	2016/17	2016/17			
Particulars			Actual	Budget	Actual	Budget	Actual	Budget			
			\$	\$	\$	\$	\$	\$			
Loan 57 Monkey Mia Bore	222,287	0	13,888	28,060	208,399	194,227	1,986	9,425			
Loan 53 - Staff Housing	62,945	0	9,673	19,660	53,272	43,285	66	3,200			
Loan 56 - Staff Housing	79,415	0	0	15,870	79,415	63,545	(607)	4,880			
	364,647	0	23,561	63,590	341,086	301,057	1,445	8,080			

26 OCTOBER 2016

	Shire of Shark Bay								
	NOTES TO THE STATEMENT OF FINANCIAL ACTIVITY								
For the Period Ended 30 September 2016									
No	Note 11: GRANTS AND CONTRIBUTIONS								

Program/Details Grant Provider 2016-17 Variations Capital **Recoup Status** Approval Operating Not Received Additions Received Budget (Deletions) \$ Ś \$ \$ Ś \$ (Y/N) GENERAL PURPOSE FUNDING 0 WALGGC 1.455.000 Grants Commission - General Υ 0 1,455,000 362,921 1.092.079 WALGGC 418,000 418,000 0 103,527 Grants Commission - Roads Υ Λ 314,473 LAW, ORDER, PUBLIC SAFETY Υ 8,130 0 8,130 FESA Grant - Operating Bush Fire Brigade Dept. of Fire & Emergency Serv. 8,130 Λ 0 Grant FESA - SES Dept. of Fire & Emergency Serv. Υ 35,000 Λ 35,000 0 0 35,000 RECREATION AND CULTURE Foreshore Revitalisation Royalties for Regions Υ 0 0 0 0 0 0 150,000 Community Bus Lotterywest Ν 150,000 0 0 n n 20,000 Υ 20,000 20.000 Grant-Foreshore Stronger Communities 0 Grant- Walking Trail Ν 50,000 50,000 0 0 TRANSPORT Road Preservation Grant State Initiative Υ 99.000 Λ 99.000 0 99.131 (131) Main Roads WA 300,000 300,000 0 126,000 174,000 Useless Loop Road - Mtce Υ Λ Y 0 8,000 Contributions - Road Projects Pipeline 8,000 8,000 0 Roads To Recovery Grant - Cap Roads to Recovery Υ 0 n n Y 2,893,604 2,893,604 2,500,000 393,604 Foreshore - DOT Boat Area Royalties for Regions 0 Υ 124.687 **RRG Grants - Capital Projects Regional Road Group** 312,000 n 124,687 C 0 Grant-RBFS Trailer Parking **Recreational Boating Facilities Scheme** Υ 750,000 750,000 0 0 n 0 0 DOT - Trailer Parking-Non Cash Contribution Department of Transport Υ 250,000 250,000 0 0 ECONOMIC SERVICES Y 0 (7,524) Contribution - Monkey Mia Dept. of Parks and Wildlife 50,000 50,000 57,524 n Y Grants - 2016 Celebrations 430,000 430,000 0 367,700 62,300 GDC and WA Tourism Miscellaneous Revenue Υ 0 Communitycontribution 0 n 0 82 C 144.687 3,761,572 TOTALS 7,228,734 0 6,896,734 2,079,931 Operating 6,896,734 3,616,885 Non-operating 332,000 144,687 7,228,734 3.761.572 Comments - Operating and Non Operating Grants

	Shire of Shark B STATEMENT OF F	•	ΊΤV	
	riod Ended 30 Se			
FOI the Pe	nou Ended 50 Se	eptember 2010		
Note 12: TRUST FUND				
Funds held at balance date over which the	ne Shire has no cor	ntrol and which ar	e	
not included in this statement are as foll	ows:			
	Opening			Closing Bal
	Balance	Amount	Amount	
Description	1 Jul 16	Received	Paid	30-Sep-1
	\$	\$	\$	\$
BCITF Levy Income	112	200	(112)	
Library Card Bond	100	100	(150)	
Bookeasy- Sales	0	156,176	(156,513)	
Kerb/Footpath Deposit	4,300	0	0	
	0	0	0	
Building Completion Bond	-			
Building Completion Bond Bond Key	2,450	550	(460)	
	2,450	550 550	(460) (275)	
Bond Key				
Bond Key Hall Bond	0	550	(275)	
Bond Key Hall Bond Police Licensing	0 4,470	550 90,231	(275) (92,760)	
Bond Key Hall Bond Police Licensing Marquee Deposit	0 4,470 0	550 90,231 700	(275) (92,760) 0	

CAPITAL WORKS PROGRAM 2016/17								
Infrastructure Assets	Strategic Plan Reference	Responsible Officer	2016/17 Budget	YTD Budget	YTD Actual	Variance (Under)/Over	YTD Actual (Renewal Exp)	Comment
Land and Buildings	Reference	officer	Loio, ir buuget	TID Duuget	TID Actual		Exp)	
Governance								
Admin Office Carpark	3.7.1	WKM	(20,000)	0	(25,439)	25,439	25 439	Project completed
Governance Total	01712		(20,000)	0		25,439		
			(_0,000)	•	(10) 100)			
Housing								
Staff housing Capital Works								
Staff Housing - 5 Spaven Way	1.2.4	CEO	(10,000)	0	0	0	0	
Staff Housing - 65 Brockman St	1.2.4	EMCD	(10,000)	0	0	0	-	
Staff Housing - 51 Durlacher St	1.2.4	EMFA	(10,000)	0	0	0		
Staff Housing - 80 Durlacher St	1.2.4	EMCD	(10,000)	0	0	0	-	
Pensioner Units Capital	3.7.1	EMCD	(20,000)	0	0	0	-	
Housing Total	0.712	Linob	(60,000)	0	0	0	-	
Recreation and Culture			(00)0007	· ·				
Denham Town Hall	3.7.1	EMCD	(30,000)	(18,000)	(1,340)	(16,660)	1 340	Project commenced.
Recreation Centre - 3 Phase Power	3.7.1	EMCD	(5,000)	0	(1,737)	1,737		Project completed.
Discovery Centre-Emergency Power	3.7.1	EMCD	(5,000)	0	(2,900)	2,900		Project completed.
Town Oval Toilets	5.7.1	EIVICE	(50,000)	(50,000)	0	(50,000)		
Recreation Centre - Signage	3.7.1	EMCD	(20,000)	(20,000)	0	(20,000)		
Necleation centre - Signage	5.7.1	LIVICD	(20,000)	(20,000)	0	(20,000)	0	
Recreation and Culture Total			(110,000)	(88,000)	(5,977)	(82,023)		
Transport			(110,000)	(88,000)	(3,377)	(82,023)		
Depot- New Ablution	3.7.1	WKM	(10,000)	0	0	0		
	5.7.1	VVNIVI	(10,000)	0	0	0		
Transport Total			(10,000)	0	0	0		
Transport Total			(10,000)	0	0	0		
Land and Buildings Tatal			(200,000)	(88.000)	(21.410)	(FC F04)		
Land and Buildings Total			(200,000)	(88,000)	(31,416)	(56,584)		
Drainage/Culverts								
Transport								
Drainage upgrades	3.7.1	WKM	(40,000)	0	0	0	-	
Transport Total			(40,000)	0	0	0)	
		L						
Drainage/Culverts Total	1	1	(40,000)	0	0	0	0	
Footpaths								
Transport								
Footpath Construction-Denham Footpath Plan	3.7.1	WKM	(50,000)	0	0	0		
Transport Total			(50,000)	0	0	0		
Footpaths Total			(50,000)	0	0	0	1	

					-			
Infrastructure Assets	Strategic Plan Reference	Responsible Officer	Annual Budget	YTD Budget	YTD Actual	Variance (Under)/Over	YTD Actual (Renewal Exp)	Comment
Furniture & Office Equip.								
Recreation And Culture								
Discovery Centre - Furniture & Equipment	2.4.1	EMCD	(10,000)	0	(1,458)	1,458	1,458	
Recreation And Culture Total			(10,000)	0	(1,458)	1,458		
Furniture & Office Equip. Total			(10,000)	0	(1,458)	1,458		
Heritage Assets								
Recreation And Culture								
Museum and Art Gallery Lighting	2.2.2	WKM	(80,000)	(80,000)	(42,560)	(37,440)	42,560	Project to be completed in October.
Refurbishment of Old Jail and Stables - c/fwd	2.2.2	WKM	(30,000)	(18,000)	(9,612)	(8,388)	9,612	Project continuing.
Recreation And Culture Total			(110,000)	(98,000)	(52,172)	(45,828)		
Heritage Assets Total			(110,000)	(98,000)	(52,172)	(45,828)		
Plant, Equipment and Vehicles								
Recreation and Culture								
Community Bus	1.1.6	WKM	(150,000)	0	0		0	
Recreation and Culture			(150,000)	0	0	0		
Transport								
Prime Mover	1.1.6	WKM	(265,000)	0	0	0	-	
Works Manager-Dual Cab Ute	1.1.6	WKM	(52,000)	0	(52,081)	52,081	,	Purchase completed.
Town- Dual Cab Ute	1.1.6	WKM	(48,000)	0	(43,253)	43,253		Purchase completed.
Town- Single Cab Ute	1.1.6	WKM	(45,000)	0	0	0	Ŭ,	
Camp Upgrades	1.1.6	WKM	(85,000)	0	0	0	0	
Major Plant Items	1.1.6	WKM	(20,000)	0	0	0	Ŭ,	
Boat Jinker	1.1.6	WKM	(200,000)	(200,000)	(98,681)	(101,319)		First two payments made for this purchase.
Transport Total			(715,000)	(200,000)	(194,015)	(5,985)		
Diant Fruitmant and Makialas Tatal				(200.000)	(404.045)	(F. 005)		
Plant, Equipment and Vehicles Total			(865,000)	(200,000)	(194,015)	(5,985)		

			26 001	OBER 201	0			
Infrastructure Assets	Strategic Plan Reference	Responsible Officer	2016/17 Budget	YTD Budget	YTD Actual	Variance (Under)/Over	YTD Actual (Renewal Exp)	Comment
Public Facilities								
Community Amenities								
Refuse Tip and Recycling	2.4.2	WKM	(378,341)	0	0	0	0	
Community Amenities Total			(378,341)	0	0	0		
Recreation And Culture								
Recreation Grounds	1.6.7	WKM	(52,000)	0	0	-	0	
Foreshore Revitalisation	3.7.1	CEO	(1,125,000)	(1,125,000)			1,007,440	Project continuing.
Pontoon for Foreshore	3.7.1	WKM	(90,000)	(90,000)	(42,729)			Pontoon paid for - installation in October.
Beach Access Ramp	3.71	WKM	(40,000)	(40,000)	(40,000)			Project Completed
Replace Shade shelters - Eastern Foreshore	3.7.1	WKM	(15,000)	(9,130)	(4,668)		4,668	Project continuing.
Practice Cricket Nets	3.7.1	WKM	(6,000)	(6,000)	0	(6,000)	0	
Childcare Centre Softfall	3.7.1	WKM	(25,000)	0	(15,934)	15,934	15,934	Project completed.
Town Oval Bore	3.7.1	WKM	(40,000)	0	(1,098)	1,098	1,098	
Recreation And Culture Total			(1,393,000)	(1,270,130)	(1,111,869)	(158,261)		
Public Facilities Total			(1,771,341)	(1,270,130)	(1,111,869)	(158,261)		

			20 001	OBER 201	0			
Infrastructure Assets	Strategic Plan Reference	Responsible Officer	Annual Budget	YTD Budget	YTD Actual	Variance (Under)/Over	YTD Actual (Renewal Exp)	Comment
Roads (Non Town)								
Transport				()				
Useless Loop Road - RRG 16/17	1.1.6	WKM	(377,600)	(74,436)	(147,971)		147,971	Project continuing.
R2R Nanga Road	1.1.6	WKM	(90,000)	0	0		0	
R2R Cycle Ways - Foreshore	1.1.6	WKM	(218,389)	(218,389)	(48,926)	(169,463)		Project continuing.
R2R 15/16 - Knight Terrace	1.1.6	WKM	0	0	(82,882)			Carry over from 15/16
R2R 15/16 -Hughes Street	1.1.6	WKM	0	0	(15,624)		15,624	Carry over from 15/16
Road Projects R2R 16/17	1.1.6	WKM	(659,800)	0	0		0	
Transport Total			(1,345,789)	(292,825)	(295,403)	(95,928)		
Roads (Non Town) Total			(1,345,789)	(292,825)	(295,403)	(95,928)	0	
Streetscapes								
Economic Services								
Overlander - Solar Light Improvements	2.1.3	EMCD	(10,000)	0	0		0	
Welcome Signage	2.1.3	EMCD	(50,000)	(12,501)	(38,280)	25,779	38,280	Project Commenced.
Economic Services Total			(60,000)	(12,501)	(38,280)	0		
Capital Expenditure Total			(4,452,130)	(1,961,456)	(1,724,613)	(361,128)		

12.3 <u>ANNUAL REPORT 2015/2016</u> FM00009

<u>Author</u>

Executive Manager Finance and Administration

Disclosure of Any Interest

Nil

Officer Recommendation

That Council -

- 1. Receive and Accept the Annual Report for the 2015/2016 financial year.
- 2. Receive and Accept the Annual Financial and Auditors reports for the 2015/2016 financial year and note the comment on ratios.
- 3. Set the date for the Annual General Meeting of electors for Wednesday 16 November 2016 commencing at 5.00pm at the Shark Bay Recreation Centre in accordance with section 5.27(2) of the *Local Government Act 1995*.

AMENDMENT TO OFFICERS RECOMMENDATION

Reason: The Council consider that the date of the electors meeting should coincide with the Council meeting and amended the recommendation.

Moved Cr Laundry Seconded Cr Prior

Council Resolution

That Council –

- 1. Receive and Accept the Annual Report for the 2015/2016 financial year.
- 2. Receive and Accept the Annual Financial and Auditors reports for the 2015/2016 financial year and note the comment on ratios.
- 3. Set the date for the Annual General Meeting of electors for Wednesday 30 November 2016 commencing at 6.30pm at the Shark Bay Recreation Centre in accordance with section 5.27(2) of the *Local Government Act 1995.* 6/0 CARRIED

Background

The 2015/2016 Annual Report, which includes the annual financial statements and auditor's report, has been prepared in accordance with section 5.53 of the *Local Government Act 1995* and is attached under separate cover.

The Annual Report highlights the Shire's achievements in 2015/2016 under the outcomes in the Strategic Community Plan.

Following the acceptance of the Annual Report the Council must have a meeting of electors not more than 56 days after the acceptance of the Annual Report for the previous financial year. This means that the last day that the Council can hold an electors' meeting is 21 December 2016.

Comment

The annual financial statements are included in the Annual Report and reflect an unqualified audit report.

The audit management report comments on the financial ratios which local government is now required to report on in the annual financial statements. The ratios particularly identified by the auditor include the debt service cover ratio, operating service ratio and the own source revenue ratio.

The auditor's comments follow:

COMMENT ON RATIOS

Ratios provide useful information when compared to industry and internal benchmarks and assist in identifying new trends. By providing this overview, we aim to improve the understanding of the trends and how they interact. This is beneficial for the allocation of scarce resources and planning for the future.

Information relating to the statutory ratios disclosed in the financial report is summarised in the table below and our commentary is provided on the following pages.

	Target	Actual	Cou	uncil's Adj	usted Ra	tios		Council's 5 Year	4 Year Av	erage ⁴
	Ratio ¹	2016	2016	2015	2014	2013	2012	Trend ²	Regional	State
Current Ratio	21	1.34	1.34	2.78*	2.91	3.27	2.78		2.44	2.29
Asset Sustainability Ratio	≥ 1.1	1.50	1.50	0.77	0.76	1.20	1.16	٠	1.49	1.23
Debt Service Cover Ratio	≥ 15	(0.95)	6.09*	8.81*	(0.15)	19.23	16.66	÷	2.40	14.01
Operating Surplus Ratio	≥ 0.15	(0.72)	(0.40)*	(0.36)*	(0.67)	0.05	(0.01)	٠	(0.50)	(0.02)
Own Source Revenue Coverage Ratio	≥ 0.9	0.36	0.36	0.45	0.46	0.46	0.47	+	0.52	0.68
Asset Consumption Ratio	≥ 0.75	0.98	0.98	0.99	0.82	0.77	0.70	+	15.32	1.16
Asset Renewal Funding Ratio	≥ 1.05	1.25	1.25	0.87	N/A	N/A	N/A	٠	3.49	1.00

1 Target ratios per Department of Local Government and Communities (DLGC) Guidelines except the Debt Service Ratio which is a target devised by Moore Stephens (and based on experience). For information, DLGC Guidelines indicate a target Debt Service Cover Ratio of 5.

2 The 5-year trend compares the adjusted 2016 ratio to the average of the adjusted ratios for last 5 years (except for the Asset Consumption and Asset Renewal Funding Ratios which are a 4-year trend).

3 The average in relation to the Regional and State comparisons is a 4 year average of 2012, 2013, 2014 and 2015. * Adjusted for "one-off" timing/ non-cash items.

1

Uability limited by a scheme approved under Professional Standards Legislation. Moore Stephens ABN 36 874 357 907. An independent member of Moore Stephens International Limited - members in principal cities throughout the world. The Perth Moore Stephens firm is not a partner or agent of any other Moore Stephens firm.

MOORE STEPHENS

COMMENT ON RATIOS (CONTINUED)

Adjustment relating to 2016

Two of the ratios in the accompanying table were distorted by an item of significant revenue relating to the early payment of 2015/16 Financial Assistance Grants (FAGs) totaling \$948,945 received on 30 June 2015. The early payment of the grant increased operating revenue in 2015 and decreased operating revenue in 2016.

This item is considered "one-off" in nature and was adjusted when calculating the ratios in the above table (as shown by "*") as were relevant comparative year ratios (which had been affected by similar "one-off" items).

Regional and State 4 Year Averages

Regional and State 4 year averages have not been adjusted for "one-off" items even though these items may have been applicable in prior years as they are based on the statutory ratios which have been reported in published financial reports. However, they still provide a useful reference point as they are indicative of a trend.

Commentary on Specific Ratios

Debt Service Cover Ratio

The Debt Service Cover Ratio measures the Shire's ability to service debt out of its uncommitted or general purpose funds available from its operations.

After adjusting for the one-off items mentioned above, the adjusted ratio remains below the target level and has continued to trend downwards. It is currently above the Regional 4 year average but below the State 4 year average.

Whilst we acknowledge the overall level of borrowings has decreased, the low level and downward trend in the ratio have occurred as a result of a decreasing operating surplus (before interest and depreciation) (refer to comments in Operating Surplus Ratio below).

Operating Surplus Ratio

The Operating Surplus Ratio represents the percentage by which the operating surplus (or deficit) differs from the Shire's own source revenue which includes rates and operating grants.

This adjusted ratio has been trending downwards over the last five years and is currently below the target level and the State average. However, it is above the Regional average.

A negative ratio indicates the local government is experiencing an operating deficit. A sustained period of deficits will erode the Shire's ability to service debt and maintain both its operational service level and asset base over the longer term.

Analysis of the Shire's Statement of Comprehensive Income indicates the main reason for the deterioration of the ratio to be the increase in operating expenditure associated mainly with the increase in materials and contracts expenditure not being matched by an increase in operating revenue during the year ended 30 June 2016.

Both Council and Management will need to consider ways to improve the operating surplus position further either via increasing revenue or by decreasing expenditure (or a combination of both). This will be dependent upon the Council and management's understanding of the Shire circumstances and the interaction operating surplus has on other ratios and operations in general.

Own Source Revenue Ratio

The Own Source Revenue Coverage Ratio measures the Shire's ability to cover operating expenses from their own source revenue. The higher the ratio, the more self-reliant the Shire is.

The ratio is below the Regional and State 4 year averages and is trending downwards. The current year has seen a significant decline in comparison to prior years.

MOORE STEPHENS

COMMENT ON RATIOS (CONTINUED)

Own Source Revenue Ratio (continued)

The downward trend appears to be due to operating expenses increasing at a greater rate than the Shire's own sources of revenue. It is noted this is mostly due to Department of Transport costs incurred which are reimbursable but received after balance date.

As can be seen in our comments for all the ratios mentioned above, the operating surplus is a common theme. The operating surplus can be improved by either increasing revenue or by decreasing expenditure (or a combination of both). Whilst we note that some grants were received in advance in the prior year and some costs were "one off" expenses, strict cash management processes should remain in place in order to improve operating surpluses.

SUMMARY

The Shire's ratio position appears reasonably consistent with prior years.

Whilst some ratios are below the accepted industry benchmark, given the relative strength of the other ratios and the Shire's balance sheet, lower ratios may be expected and acceptable in the short term, provided other measures/strategies are maximised.

Notwithstanding this, a number of the ratios do appear to be trending downwards over the longer term and this should be considered moving forward.

We would also like to take this opportunity to stress one-off assessments of ratios at a particular point in time carl only provide a snapshot of the financial position and operating situation of the Shire. As is the case with all ratios and indicators, their interpretation is much improved if they are calculated as an average over time with the relevant trends being considered.

We will continue to monitor the financial position and ratios in future financial years and suggest it is prudent for Council and management to do so also as they strive to manage the scarce resources of the Shire.

The auditor also commented that Council and management will need to consider ways to improve the operating position either by increasing own source revenue or by decreasing expenditure.

The budgets presented over the past have indicated the reliance upon external funding, escalating operational costs due to new assets and the importance of establishing whole of life costs when considering the procurement of additional assets.

It is important that the Council and management review all areas of service delivery in each budget and ensure all new asset proposals have the ongoing operational requirements fully assessed against the community's willingness to fund the ongoing expense.

Legal Implications

Sections 5.53, 5.54 and 5.55 of the *Local Government Act 1995* refer to the acceptance of the annual report.

Policy Implications

There are no policy implications associated with this report.

<u>Financial Implications</u> The annual report includes the Shire's audited annual financial statements, which present the Shire's financial position as at 30 June 2016 and is a useful tool for evaluating the Shire's operations.

Strategic Implications

- Outcome 4.1 The Shire is efficient in its operations, actively listens to the community and anticipates and responds to the community's needs.
- Strategy 4.1.3 Maintain accountability and financial responsibility

Risk Management

There is a low risk associated with this item. Council needs to adopt the annual report to maintain compliance with the *Local Government Act 1995*.

C Wood

Voting Requirements Absolute Majority Required

Signatures

Author

Chief Executive Officer

Date of Report

F Anderson

11 October 2016

13. <u>TOWN PLANNING REPORT</u>

13.1 <u>APPLICATION FOR PORTABLE SIGN IN A THOROUGHFARE (KNIGHT TERRACE ROAD</u> <u>RESERVE) – ADJACENT UNIT 1/71 KNIGHT TERRACE, DENHAM</u> LE00007 / P1503

<u>Author</u>

Liz Bushby, Gray and Lewis Landuse Planners

<u>DISCLOSURE OF ANY INTEREST</u> Declaration of Interest: Gray and Lewis Nature of Interest: Financial Interest as receive planning fees for advice to the Shire – Section 5.60A of *Local Government Act 1995* Declaration of Interest: Cr Ridgley Nature of Interest: Proximity Interest as rents a shop in the same Street.

Cr Ridgley left the Council Chamber at 3.38 pm.

Officer Recommendation

That Council:

- 1. Refuse the application for a Permit for a portable sign within Knight Terrace Road Reserve (adjacent to 1/71 Knight Terrace, Denham) under the Shire of Shark Bay Local Law 'Activities in Thoroughfares and Public Places and Trading Local Law' for the following reasons:
 - (i) The sign is proposed on a footpath with a minimal setback to the carriageway (constructed road reserve of Knight Terrace).

Council does not have discretion to approve a portable sign in this location as Clause 3.2(3) of the Local Law does not permit signs on footpaths or within 3 metres of a carriageway.

- 2. Note the (confidential) legal advice provided in Attachment 1.
- 3. Resolve to adopt Option 1 to retain existing local laws without review as outlined in this report.

Moved	Cr Capewell
Seconded	Cr Laundry

Council Resolution That Council:

- 1. Refuse the application for a Permit for a portable sign within Knight Terrace Road Reserve (adjacent to 1/71 Knight Terrace, Denham) under the Shire of Shark Bay Local Law 'Activities in Thoroughfares and Public Places and Trading Local Law' for the following reasons:
 - (i) The sign is proposed on a footpath with a minimal setback to the carriageway (constructed road reserve of Knight Terrace).

Council does not have discretion to approve a portable sign in this location as Clause 3.2(3) of the Local Law does not permit signs on footpaths or within 3 metres of a carriageway.

- 2. Note the (confidential) legal advice provided in Attachment 1.
- 3. Resolve to adopt Option 1 to retain existing Local Law without review as outlined in this report.

5/0 CARRIED

Cr Ridgley returned to Council Chamber at 3.46 pm.

BACKGROUND

Zoning

Knight Terrace is reserved for 'Local Road' under the Shire of Shark Bay Local Planning Scheme No 3. As it is a scheme reserve all development requires planning approval.

Gray & Lewis has not requested lodgement of a planning application by the applicant due to non-compliance with the Local Laws which is explained in this report.

Location

There is an existing surf shop located on Strata Lot 1 Knight Terrace (near the corner of Durlacher Street). The verandah of the shop is within the Knight Terrace Road Reserve.



Source: Landgate

COMMENT

Description of Proposal

An application has been lodged by Ms Wendy Farcich proposing a portable A-frame sign within the Knight Terrace Road Reserve directly in front of an existing surf shop (known as 'Surf N Dolphin').


The sketch plan provided by the applicant indicates that the building is 2.5 metres from the constructed road – refer plan overpage.

The portable sign is proposed to measure 60 centimetres in width and 90 centimetres in height.

Map of the Placement Location: KNIGHT TOE	7.5 METRES
	SIGNS HEAL
	8
	i
	met Key
Sile P	FRONT

Shire staff have advised that the sign is already being displayed – photograph over page.

26 OCTOBER 2016



Officer Comment

• Assessment in accordance with Local Law Requirements

The proposed sign is construed as a 'portable sign' under the Shire of Shark Bay 'Activities in Thoroughfares and Public Places and Trading Local Law'. A portable sign is defined in the Local Law as '*means a portable free standing advertising sign*'.

The application does not comply with the local law as summarised in the table below:

Clause 3.2(3)	Officer Comment
A person shall not erect or place an	
advertising sign -	
a) on a footpath	The sign is located on a brick paved
	footpath.
b) over a footpath where the vertical	N/A
clearance between the sign and footpath	
is less than 2.5 metres	
c) on or within 3 metres of a carriageway	The sign is located less than 3 metres
	from the carriageway (which is the
	constructed road). The surf shop
	building is only located approximately 2.5
	metres from the carriageway.

20 OCTOBER 2010		
d) in any other location where, in the opinion of the local government the sign is likely to obstruct lines of sight along a thoroughfare or cause danger to any	This is subjective however there may be potential for the sign to be a trip hazard, especially for visually impaired people.	
person using the thoroughfare or	The sign also reduces the width of available unimpeded footpath for pedestrians, wheelchairs, and gophers.	
e) on any natural feature, including a rock or tree, on a thoroughfare or any ridge or the structural approaches to a bridge.	N/A	

Legal advice has been obtained from McLeods Barristers and Solicitors and Council has no discretion to approve a permit for the proposed sign under the Local Law – refer Confidential Attachment 1.

• Local Laws – Options available to Council

The Local Laws were last amended in August 2014. Council may continue with the current Local Laws or may instigate a future review of the Local Laws.

The options are discussed below:

OPTION 1 – RETAIN EXISTING LOCAL LAWS WITHOUT REVIEW

The existing Local Laws place restrictions which substantially limit potential for portable signs to be used extensively along Knight Terrace as:

- 1. The majority of the verge adjacent to businesses is brick paved footpath.
- 2. There are limited locations where a 3 metre distance to the constructed road reserve can be achieved.

The benefit of the existing local law is that it prevents any proliferation of portable signs along Knight Terrace. The use of portable signs by multiple businesses along Knight Terrace has potential to have an accumulative visual impact and negatively impact on the existing streetscape.

It also means that existing footpaths are protected from signs to maximise walkability, pedestrian safety and reduce potential 'trip hazard' or obstruction for persons with disabilities.

Gray & Lewis has researched a random sample of 14 other metropolitan and regional local government Local Laws for 'Activities in Thoroughfares and Public Places' to provide a comparisons to the Shire of Shark Bay Local Law.

Most of the sample checked have identical provisions to Shark Bay. The following Shires have Local laws which do not allow signs on a footpath or within 3 metres of a carriageway:

- Shire of Kojonup
- Shire of Moora
- Shire of Geraldton

- Shire of Irwin
- Shire of Kalgoorlie Boulder
- Town of Victoria Park
- City of Stirling
- City of Subiaco
- Shire of Exmouth
- Shire of Collie
- Shire of Esperance

Three exceptions were found as the following local governments do not allow signs on footpaths, however have different distances permissible between a sign and the carriageway:

Local Government	Distance to carriageway
City of Subiaco	2 metres
Shire of Busselton	1 metre
Shire of Lake Grace	No distance stipulated. Does not permit
	signs on a carriageway.

Gray & Lewis favours Option 1 to maximise pedestrian safety and minimise potential for signs to impact on streetscape. Ultimately this is however a matter for Council determination.

It should be noted that there are a range of other signs that businesses such as the Surf Shop can use for advertising such as signs within the building facing outwards from a window, or signs overhanging pathways which achieve a minimum vertical distance of 2.5 metres.

OPTION 2 – REVIEW EXISTING LOCAL LAWS

The Shire can undertake a review of the existing Local Laws especially if Council seeks to allow increased flexibility for portable signs in the Knight Terrace Road Reserve.

As a minimum the review could potentially allow signs on footpaths and relax the distance between signs and the carriageway / constructed road.

If the Shire sought to undertake a more comprehensive review it could employ several measures such as:

- Take into account established building setbacks
- Consult with other local governments who have more relaxed local laws
- Undertake a community survey to gauge wider public opinion.

LEGAL IMPLICATIONS

Shire of Shark Bay Local Planning Scheme No 3 – Discussed in the body of this report.

POLICY IMPLICATIONS

There are no policy implications relative to this report.

FINANCIAL IMPLICATIONS

The Shire pays consultancy fees to Gray & Lewis for planning advice. The Shire would need to allocate funds for any Local Law review.

STRATEGIC IMPLICATIONS

The Local Laws have strategic implications as signs have potential to change the existing streetscape.

RISK MANAGEMENT

If the Local laws are reviewed the Shire needs to take into account pedestrian safety.

VOTING REQUIREMENTS Simple Majority Required

SIGNATURES Author

L Bushby

F Anderson

Chief Executive Officer

Date of Report

12 October 2016

Kojanp

16 May 2000]

GOVERNMENT GAZETTE, WA

2353

"portable direction sign" means a portable free standing direction sign; and "portable sign" means a portable free standing advertising sign.

Division 2-Permit

3.2 Advertising signs and portable direction signs

(1) A person shall not, without a permit-

(a) erect or place an advertising sign on a thoroughfare; or

(b) post any bill or paint, place or affix any advertisement on a thoroughfare.

(2) Notwithstanding subclause (i), a permit is not required in respect of a portable direction sign which neither exceeds 500mm in height nor 0.5m2 in area provided that the sign is placed or erected on a thoroughfare on an infrequent or occasional basis only to direct attention to a place, activity or event during the hours of that activity or event.

(3) Notwithstanding subclause (1), a person shall not erect or place an advertising sign-

(a) on a feetpath;

(b) over any footpath where the resulting vertical clearance between the sign and the footpath is less than 2.5 metres:

(c) on or within 3 metres of a carriageway;

- (d) In any other location where, in the opinion of the local government, the sign is likely to obstruct lines of sight along a thoroughfare or cause danger to any person using the thoroughfare; or
- (e) on any natural feature, including a rock or tree, on a thoroughfare, or on any bridge or the structural approaches to a bridge

3.3 Matters to be considered in determining application for permit

In determining an application for a permit for the purpose of clause 3.2(1), the local government is to have regard to

- (a) any other written law regulating the erection or placement of signs within the district;
- (b) the dimensions of the sign:
- (c) other advertising signs already approved or crected in the vicinity of the proposed location of the struc
- (d) whether or not the sign will create a hazard to persons using a thoroughfare; and
- (e) the amount of the public liability insurance cover, if any, to be obtained by the applicant.

Division 3-Conditions on permit

3.4 Conditions on portable sign

If the local government approves an application for a permit for a portable sign, the application is to be taken to be approved subject to the following conditions—

- (a) the portable sign shall-
 - L not exceed one metre in height;
 - ii. not exceed an area of 1 metre square on any side;
 - iii. relate only to the business activity described on the permit;
 - ly. contain letters not less than 200mm in height;
 - not be erected in any position other than immediately adjacent to the building or the business to which the sign relates;
 - vi. he removed each day at the close of the business to which it relates and not be erected again until the business next opens for trading:
 - vii. be secured in position in accordance with any requirements of the local government;
 - viil. be placed so as not to obstruct or impede the reasonable use of a thoroughfare or access to a place by any person; and
 - tx. be maintained in good condition; and
- (b) no more than one portable sign shall be erected in relation to the one building or business.

3.5 Conditions on election sign

If the local government approves an application for a permit for the exection or placement of an election sign on a thoroughfare, the application is to be taken to be approved subject to the sign

- (a) being erected at least 30 metres from any intersection;
- (b) being free standing and not being affixed to any existing sign, post, power or light pole, or similar structure;
- (c) being placed so as not to obstruct or impede the reasonable use of a thoroughfare, or access to a place by any person;
- (d) being placed so as not to obstruct or impede the vision of a driver of a vehicle entering or leaving a thoroughfare or crossing:
- (e) being maintained in good condition;
- (f) not being erected until the election to which it relates has been officially announced;

Moora

advertising sign means a sign used for the purpose of advertisement and includes an election sign;

direction slgn means a sign which indicates the direction of another place, activity or event, but does not include any such sign erected or affixed by the local government or the Commissioner of Main Roads;

election sign means a sign or poster which advertises any aspect of a forthcoming Federal, State or Local Government election; and

portable direction sign means a portable free standing direction sign; and

portable sign means a portable free standing advertising sign.

Division 2 - Permit

3.2 Advertising signs and portable direction signs

- (1) A person shall not, without a permit -
 - (a) erect or place an advertising sign on a thoroughfare; or
 - (b) post any bill or paint, place or affix any advertisement on a thoroughfare.
- (2) Notwithstanding subclause (1), a permit is not required in respect of a portable direction sign which neither exceeds 500mm in height nor 0.5m² in area, provided that the sign is placed or erected on a thoroughfare on an infrequent or occasional basis only to direct attention to a place, activity or event during the hours of that activity or event.
- (3) Notwithstanding subclause (1), a person shall not erect or place an advertising sign -

(a) on a footpath;

- (b) over any footpath where the resulting vertical clearance between the sign and the footpath is less than 2.5m;
- (c) on or within 3m of a carriageway;
- (d) in any other location where, in the opinion of the local government, the sign is likely to obstruct lines of sight along a thoroughfare or cause danger to any person using the thoroughfare; or

Carolden

3120

GOVERNMENT GAZETTE, WA

13 July 2012

Division 7-Driving on a closed thoroughfare

- 2.19 No driving on closed thoroughfare
- (1) A person shall not drive or take a vehicle on a closed thoroughfare unless-
 - (a) it is in accordance with any limits or exceptions specified in the order made under section 3.50 of the Act; or
 - (b) the person has first obtained a permit.

(2) In this clause-

closed thoroughfare means a thoroughfare wholly or partially closed under section 3.50 or 3.50A of the Act.

PART 3-ADVERTISING SIGNS ON THOROUGHFARES

Division 1-Preliminary

3.1 Interpretation

In this Part, unless the context otherwise requires-

- advertising sign means a sign used for the purpose of advertisement and includes an election sign;
- direction sign means a sign which indicates the direction of another place, activity or event, but does not include any such sign erected or affixed by the local government or the Commissioner of Main Roads;
- election sign means a sign or poster which advertises any aspect of a forthcoming Federal, Strie or Local Government election;

portable direction sign means a portable free standing direction sign; and

portable sign means a portable free standing advertising sign.

Division 2-Permit

3.2 Advertising signs and portable direction signs

- (1) A person shall not, without a permit-
 - (a) erect or place an advertising sign on a thoroughfare; or
 - (b) post any bill or paint, place or affix any advertisement on a thoroughfare.

(2) Notwithstanding subclause (1), a parmit is not required in respect of a portable direction sign which neither exceeds 500 millimetres in height nor 0.5 square metres in area, provided that the sign is placed or erected on a thoroughfare on an infrequent or occasional basis only to direct attention to a place, activity or event during the hours of that activity or event.

(3) Notwithstanding subclause (1), a person shall not erect or place an advertising sign-

(a) on a footpath;

- (b) over any footpath where the resulting vertical clearance between the sign and the footpath is less than 2.5 metres;
- (c) on or within 3 metres of a carriageway;
- (d) in any other location where, in the opinion of the local government, the sign is likely to obstruct lines of sight along a thoroughfare or cause danger to any person using the thoroughfare; or
- (c) on any natural feature, including a rock or tree, on a thoroughfare, or on any bridge or the atructural approaches to a bridge.

3.3 Matters to be considered in determining application for permit

In determining an application for a permit for the purpose of clause 3.2(1), the local government is to have regard to-

- (a) any other written law regulating the erection or placement of signs within the district;
- (b) the dimensions of the sign;
- (c) other advertising signs already approved or erected in the vicinity of the proposed location of the sign;
- (d) whether or not the sign will create a hazard to persons using a thoroughfare; and
- (e) the amount of the public liability insurance cover, if any, to be obtained by the applicant.

Division 3-Conditions on permit

3.4 Conditions on portable sign

If the local government approves an application for a permit for a portable sign, the application is to be taken to be approved subject to the following conditions—

- (a) the portable sign shall-
 - (i) not exceed 1 metre in height;
 - (ii) not exceed an area of 1 square metre on any side;

IRNIN

PART 3 - ADVERTISING SIGNS ON THOROUGHFARES

Division 1 - Preliminary

3.1 Interpretation

In this Part, unless the context otherwise requires -

"advertising sign" means a sign used for the purpose of advertisement and includes an "election sign";

"direction sign" means a sign which indicates the direction of another place, activity or event, but does not include any such sign erected or affixed by the local government or the Commissioner of Main Roads;

"election sign" means a sign or poster which advertises any aspect of a forthcoming Federal, State or Local Government election; and

"portable direction sign" means a portable free standing direction sign; and

"portable sign" means a portable free standing advertising sign.

Division 2 - Permit

- 3.2 Advertising signs and portable direction signs
- (1) A person shall not, without a permit -
 - (a) erect or place an advertising sign on a thoroughfare; or
 - (b) post any bill or paint, place or affix any advertisement on a thoroughfare.
- (2) Notwithstanding subclause (1), a permit is not required in respect of a portable direction sign which neither exceeds 500mm in height nor 0.5m² in area, provided that the sign is placed or erected on a thoroughfare on an infrequent or occasional basis only to direct attention to a place, activity or event during the hours of that activity or event.

(3) Notwithstanding subclause (1), a person shall not erect or place an advertising sign -

(a) on a footpath;

- (b) over any footpath where the resulting vertical clearance between the sign and the footpath is less than 2.5m;
- (c) on or within 3m of a carriageway;
- (d) in any other location where, in the opinion of the local government, the sign is likely to obstruct lines of sight along a thoroughfare or cause danger to any person using the thoroughfare; or

KAL - BOUDER

- "direction sign" means a sign which indicates the direction of another place, activity or event, but does not include any such sign erected or affixed by the local government or the Commissioner of Main Roads;
- "election sign" means a sign or poster which advertises any aspect of a forthcoming Federal, State or Local Government election; and

"portable direction sign" means a portable free standing direction sign; and

"portable sign" means a portable free standing advertising sign.

DIVISION 2 - PERMIT

3.2 ADVERTISING SIGNS AND PORTABLE DIRECTION SIGNS

- (1) A person shall not, without a permit -
 - (a) erect or place an advertising sign on a thoroughfare; or
 - (b) post any bill or paint, place or affix any advertisement on a thoroughfare.
- (2) Erection or placement of a direction sign under subclause (1) may only be approved if, in the opinion of the local government, the place, activity or event to which the sign is giving direction, is of special interest and importance to members of the travelling public.
- (3) The local government may approve an application for a permit under subclause (1) from a person engaged in the sale of real estate in respect of a specified number and type of 'Home Open' signs.
- (4) Notwithstanding subclause (1), a permit is not required in respect of a portable direction sign which neither exceeds 500mm in height nor 0.5m² in area, provided that the sign is placed or erected on a thoroughfare on an infrequent or occasional basis only to direct attention to a place, activity or event during the hours of that activity or event.
- (5) Notwithstanding subclause (1), a person shall not erect or place an advertising sign-

(a) on a footpath:

- (b) over any footpath where the resulting vertical clearance between the sign and the footpath is less than 2.4m;
- (c) on or within 3m of a carriageway;
- (d) in any other location where, in the opinion of the local government, the sign is likely to obstruct lines of sight along a thoroughfare or cause danger to any person using the thoroughfare; or
- (e) on any natural feature, including a rock or tree, on a thoroughfare, or on any bridge or the structural approaches to a bridge.

3.3 MATTERS TO BE CONSIDERED IN DETERMINING APPLICATION FOR PERMIT

In determining an application for a permit for the purpose of clause 3.2(1), the local government is to have regard to -

- any other written law regulating the erection or placement of signs within the district;
- (b) the dimensions of the sign;
- (c) other advertising signs already approved or erected in the vicinity of the proposed location of the sign;
- (d) whether or not the sign will create a hazard to persons using a thoroughfare; and

Activities on Thoroughfares and Trading in Thoroughfares and Public Places Local Law Version YLL00 131005

12

VIC PARK

Page 10

Activities on Thoroughfares and Trading in Thoroughfares and Public Places Local Law 2000 Amended 050503.doc

"portable direction sign" means a portable free standing direction sign; and "portable sign" means a portable free standing advertising sign.

Division 2-Permit

3.2 Advertising signs and portable direction signs

(1) A person shall not, without a permit-

(a) erect or place an advertising sign on a thoroughfare; or

(b) post any bill or paint, place or affix any advertisement on a thoroughfare.

(2) Notwithstanding subclause (1), a permit is not required in respect of a portable direction sign which neither exceeds 1,000mm in height nor 1.0m² in area, provided that the sign is placed or erected on a thoroughfare on an infrequent or occasional basis only to direct attention to a place, activity or event during the hours of that activity or event.

(3) Notwithstanding subclause (1), a person shall not erect or place an advertising sign-

(a) on a footpath;

(b) over any footpath where the resulting vertical clearance between the sign and the footpath is less than 2.5m;

(c) on or within 3m of a carriageway;

- (d) in any other location where, in the opinion of the local government, the sign is likely to obstruct lines of sight along a thoroughfare or cause danger to any person using the thoroughfare; or
- (e) on any natural feature, including a rock or tree, on a thoroughfare, or on any bridge or the structural approaches to a bridge.

3.3 Matters to be considered in determining application for permit

In determining an application for a permit for the purpose of clause 3.2(1), the local government is to have regard to

- (a) any other written law regulating the crection or placement of signs within the district;
- (b) the dimensions of the sign;
- (c) other advertising signs already approved or exected in the vicinity of the proposed location of the sign:
- (d) whether or not the sign will create a hazard to persona using a thoroughfare; and
- (e) the amount of the public liability insurance cover, if any, to be obtained by the applicant.

Division 3-Conditions on permit

3.4 Conditions on portable sign

If the local government approves an application for a permit for a portable sign, the application is to be taken to be approved subject to the following conditions

- (a) the portable sign shall-
 - (i) not exceed 1m in height;
 - (ii) not exceed an area of 1m? on any side;
 - (iii) relate only to the business activity described on the permit;
 - (iv) contain letters not less than 100mm in height;
 - (y) not be erected in any position other than immediately adjacent to the building or the business to which the sign relates;
 - (vi) he removed each day at the close of the business to which it relates and not be exected again until the business next opens for trading;
 - (vii) be secured in position in accordance with any requirements of the local government;
 - (viii) be placed so as not to obstruct or impede the reasonable use of a thoroughfave or access to a place by any person; and
 - (ix) he maintained in good condition; and
- (b) no more than one portable sign shall be crected in relation to the one building or business.

3.5 Conditions on election sign

If the local government approves an application for a permit for the erection or placement of an election sign on a thoroughfare, the application is to be taken to be approved subject to the sign-

- (a) being erected at least 30m from any intersection;
- (b) being free standing and not being affixed to any existing sign, post, power or light pole, or similar structure;
- (c) being placed so as not to obstruct or impede the reasonable use of a thoroughfare, or access to a place by any person;
- (d) being placed so as not to obstruct or impede the vision of a driver of a vehicle entering or leaving a thoroughfare or crossing;
- (e) being maintained in good condition;
- not being erected until the election to which it relates has been officially announced;

STIRUNG

"portable sign" means a portable free standing advertising sign.

Division 2 - Permit

3.2 Advertising signs and portable direction signs

- A person shall not, without a permit
 - (a) erect or place an advertising sign on a thoroughfare; or
 - (b) post any bill or paint, place or affix any advertisement on a thoroughfare.
- (2) Notwithstanding subclause (1), a permit is not required in respect of a portable direction sign which neither exceeds 500mm in height nor 0.5m² in area, provided that the sign is placed or erected on a thoroughfare on an infrequent or occasional basis only to direct attention to a place, activity or event during the hours of that activity or event.
- (3) Notwithstanding subclause (1), a person shall not erect or place an advertising sign -

(a) on a footpath;

- (b) over any footpath where the resulting vertical clearance between the sign and the footpath is less than 2.5m;
- (c) on or within 3m of a carriageway;
- (d) in any other location where, in the quinion of the local government, the sign is likely to obstruct lines of sight along a thoroughfare or cause danger to any person using the thoroughfare; or
- (c) on any natural feature, including a rock or tree, on a thoroughfare, or on any bridge or the structural approaches to a bridge.

3.3 Matters to be considered in determining application for permit

In determining an application for a permit for the purpose of clause 3.2(1), the local government is to have regard to -

- (a) any other written law regulating the crection or placement of signs within the disrict;
- (b) the dimensions of the sign;
- (c) other advertising signs already approved or erected in the vicinity of the proposed location of the sign;
- (d) whether or not the sign will create a hazard to persons using a thoroughfare; and
- (c) the amount of the public liability insurance cover, if any, to be obtained by the applicant.

Division 3 - Conditions on permit

3.4 Conditions on portable sign

Exmenter,

PART 3 - ADVERTISING SIGNS ON THOROUGHFARES

Traffic-control signals and traffic signs

See regulation 301 of the Road Traffic Code 1975.

Division 1 - Preliminary

3.1 Interpretation

In this Part, unless the context otherwise requires -

"advertising sign" means a sign used for the purpose of advertisement and includes an "election sign";

"direction sign" means a sign which indicates the direction of another place, activity or event, but does not include any such sign erected or affixed by the local government or the Commissioner of Main Roads;

"election sign" means a sign or poster which advertises any aspect of a forthcoming Federal, State or Local Government election; and

"portable direction sign" means a portable free standing direction sign; and

"portable sign" means a portable free standing advertising sign.

Division 2 - Permit

3.2 Advertising signs and portable direction signs

- (1) A person shall not, without a permit -
 - (a) erect or place an advertising sign on a thoroughfare; or
 - (b) post any bill or paint, place or affix any advertisement on a thoroughfare.
- (2) Notwithstanding subclause (1), a permit is not required in respect of a portable direction sign which neither exceeds 500mm in height nor 0.5m² in area, provided that the sign is placed or erected on a thoroughfare on an infrequent or occasional basis only to direct attention to a place, activity or event during the hours of that activity or event.

(3) Notwithstanding subclause (1), a person shall not erect or place an advertising sign-

(a) on a footpath;

 (b) over any footpath where the resulting vertical clearance between the sign and the footpath is less than 2.5m;

Page 17

(c) on or within 3m of a carriageway;

- (d) in any other location where, in the opinion of the local government, the sign is likely to obstruct lines of sight along a thoroughfare or cause danger to any person using the thoroughfare; or
- (e) on any natural feature, including a rock or tree, on a thoroughfare, or on any bridge or the structural approaches to a bridge.

3.3 Matters to be considered in determining application for permit

In determining an application for a permit for the purpose of clause 3.2(1), the local government is to have regard to -

- (a) any other written law regulating the erection or placement of signs within the district;
- (b) the dimensions of the sign;
- (c) other advertising signs already approved or erected in the vicinity of the proposed location of the sign;
- (d) whether or not the sign will create a hazard to persons using a thoroughfare; and
- (e) the amount of the public liability insurance cover, if any, to be obtained by the applicant.

Division 3 - Conditions on permit

3.4 Conditions on portable sign

If the local government approves an application for a permit for a portable sign, the application is to be taken to be approved subject to the following conditions -

- (a) the portable sign shall -
 - (i) not exceed 1m in height;
 - (ii) not exceed an area of 1m2 on any side;
 - (iii) relate only to the business activity described on the permit;
 - (iv) contain letters not less than 200mm in height;
 - (v) not be erected in any position other than immediately adjacent to the building or the business to which the sign relates;
 - (vi) be removed each day at the close of the business to which it relates and not be erected again until the business next opens for trading;
 - (vii) be secured in position in accordance with any requirements of the local government;
 - (viii) be placed so as not to obstruct or impede the reasonable use of a thoroughfare or access to a place by any person; and
 - (ix) be maintained in good condition; and
- (a) no more than one portable sign shall be erected in relation to the one building or business.

Page 18



5508

GOVERNMENT GAZETTE, WA

13 November 2012

PART 3-ADVERTISING SIGNS ON THOROUGHFARES

Division 1-Preliminary

3.1 Interpretation

In this Part, unless the context otherwise requires-

- advertising sign means a sign used for the purpose of advertisement and includes an "election sign"
- direction sign means a sign which indicates the direction of another place, activity or event, but does not include any such sign crected or affixed by the local government or the Commissioner of Main Roads;
- election sign means a sign or poster which advertises any aspect of a forthcoming Federal, State or Local Government election;
- portable direction sign means a portable free standing direction sign excluding mobile electronic message boards; and
- portable sign means a partable free standing advertising sign excluding mobile electronic message boards.

Division 2-Permit

3.2 Advertising signs and portable direction signs

(1) A person shall not, without a permit-

- (a) erect or place an advertising sign on a thoroughfare; or
- (b) post any bill or paint, place or affix any advertisement on a thoroughfare.

(2) Notwithstanding subclause (1), a permit is not required in respect of a portable direction sign which neither exceeds 500mm in height nor 0.5m² in area, provided that the sign is placed or erected on a thoroughfare on an infrequent or occasional basis only to direct attention to a place, activity or event during the hours of that activity or event.

(3) Notwithstanding subclause (1), a person shall not erect or place an advertising sign-

(a) on a footpath;

(b) over any footpath where the resulting vertical clearance between the sign and the footpath is less than 2.5m;

(c) on or within 3m of a carriageway;

- (d) in any other location where, in the opinion of the local government, the sign is likely to obstruct lines of sight along a thoroughfare or cause danger to any person using the thoroughfare; or
- on any natural feature, including a rock or tree, on a thoroughfare, or on any bridge or the (0) structural approaches to a bridge.

3.3 Matters to be considered in determining application for permit

In determining an application for a permit for the purpose of clause 3.2(1), the local government is to have regard to

- (a) any other written law regulating the erection or placement of signs within the district;
- (b) the dimensions of the sign;
- (c) other advertising signs already approved or erected in the vicinity of the proposed location of the sign:
- (d) whether or not the sign will create a hazard to persons using a thoroughfare; and
- (e) the amount of the public liability insurance cover, if any, to be obtained by the applicant.

Division 3-Conditions on permit

3.4 Conditions on portable sign

If the local government approves an application for a permit for a portable sign, the application is to be taken to be approved subject to the following conditions—

- (a) the portable sign shall-
 - (i) not exceed 1m in height;
 - (ii) not exceed an area of 1m² on any side;
 - (iii) relate only to the business activity described on the permit;
 - (iv) contain letters not less than 200mm in height;
 - not be crected in any position other than immediately adjacent to the building or the (v) business to which the sign relates;
 - (vi) be removed each day at the close of the business to which it relates and not be erected again until the business next opens for trading;
 - (vii) he secured in position in accordance with any requirements of the local government; (viii) be placed so as not to obstruct or impede the reasonable use of a thoroughfare or access
 - to a place by any person; and
 - (ix) be maintained in good condition; and
- (b) no more than one portable sign shall be erected in relation to the one building or business.

Esperance

3.2 Advertising signs and portable direction signs

- (1) A person shall not, without a permit -
 - (a) erect or place an advertising sign on a thoroughfare; or
 - (b) post any bill or paint, place or affix any advertisement on a thoroughfare.
- (2) Notwithstanding subclause (1), a permit is not required in respect of a portable direction sign which neither exceeds 500mm in height nor 0.5m² in area, provided that the sign is placed or crected on a thoroughfare on an infrequent or occasional basis only to direct attention to a place, activity or event during the hours of that activity or event.

(3) Norwithstanding subclause (1), a person shall not erect or place an advertising sign -

(a) on a footpath;

- (b) over any footpath where the resulting vertical clearance between the sign and the footpath is less than 2.5m;
- (c) on or within 3m of a carriageway;
- (d) in any other location where, in the opinion of the local government, the sign is likely to obstruct lines of sight along a thoroughfare or cause danger to any person using the thoroughfare; or
- (c) on any natural feature, including a rock or tree, on a thoroughfare, or on any bridge or the structural approaches to a bridge.

3.3 Matters to be considered in determining application for permit

In determining an application for a permit for the purpose of clause 3.2(1), the local government is to have regard to -

- any other written law regulating the crection or placement of signs within the district;
- (b) the dimensions of the sign;
- (c) other advertising signs already approved or erected in the vicinity of the proposed location of the sign;
- (d) whether or not the sign will create a hazard to persons using a thoroughtare; and
- (e) the amount of the public liability insurance cover, if any, to be obtained by the applicant.

Division 3 - Conditions on permit

3.4 Conditions on portable sign

If the local government approves an application for a permit for a portable sign, the application is to be taken to be approved subject to the following conditions -

- (a) the portable sign shall -
 - (i) not exceed 1m in height;
 - (ii) not exceed an area of 1m² on any side;
 - (iii) relate only to the business activity described on the permit;
 - (iv) contain letters not less than 200mm in height;
 - (v) not be exected in any position other than immediately adjacent to the building or the business to which the sign relates;
 - (vi) be removed each day at the close of the business to which it relates and not be crected again until the business next opens for trading;

Donyhaok Baling-p

Division 2 - Permit

4.2 Advertising signs and portable direction signs

- (1) A person shall not, without a permit -
 - (a) crect or place an advertising sign on a thoroughfare, or
 - (b) post any bill or paint, place or affix any advertisement on a thoroughfare.
- (2) Notwithstanding sub-clause (1), a permit is not required in respect of a portable direction sign which neither exceeds 500mm in height nor 0.5m² in area, provided that the sign s placed or erected on a thoroughfare on an infrequent or occasional basis only to direct attention to a place, activity or event during the hours of that activity or event.
- (3) Notwithstanding sub-clause (1), a person shall not erect or place an advertising sign -

(a) on a pathway;

- (b) over any pathway where the resulting vertical clearance between the sign and the footpath is less than 2.5m;
- (c) on or within 3m of a carriageway;
- in any other location where, in the opinion of the local government, the sign is likely to obstruct lines of sight along a thoroughfare or cause danger to any person using the thoroughfare; or
- (e) on any natural feature, including a rock or tree, on a thoroughfare, or on any bridge or the structural approaches to a bridge.

4.3 Matters to be considered in determining application for permit

In determining an application for a permit for the purpose of clause 4.2(1), the local government is to have regard to -

- any other written law regulating the erection or placement of signs within the district;
- (b) the dimensions of the sign;
- (c) other advertising signs already approved or crected in the vicinity of the proposed location of the sign;
- (d) whether or not the sign will create a hazard to persons using a thoroughfare; and
- (c) the amount of the public liability insurance cover, if any, to be obtained by the applicant.

Division 3 - Conditions on permit

4.4 Conditions on portable sign

If the local government approves an application for a permit for a portable sign, the application is to be taken to be approved subject to the following conditions -

0D0K-FSI data/Finance_Admin/Admin/Governmee Officer/Local Laus/Thomaghtares/Activities on Thumaghtares/&c Local Lau (consolidated 2016).doc

13.2 <u>PROPOSED RETAINING WALL – LOT 154 (7) SUNTER PLACE, DENHAM</u> P1389

<u>Author</u>

Liz Bushby, Gray and Lewis Landuse Planners

<u>DISCLOSURE OF ANY INTEREST</u> Declaration of Interest: Gray and Lewis Nature of Interest: Financial Interest as receive planning fees for advice to the Shire – Section 5.60A of *Local Government Act 1995* Declaration of Interest: Cr Cowell Nature of Interest: Proximity Interest as owns property across the road in Sunter Place.

Cr Cowell left Council Chamber at 3.47pm

Cr Capewell assumed the Chair.

Moved	Cr Ridgley
Seconded	Cr Laundry

Council Resolution

That Council:

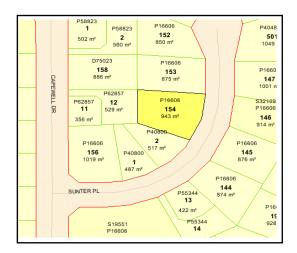
- 1. Approve the planning application for a retaining wall on Lot 154 (7) Sunter Place, Denham subject to the following conditions:
 - (i) The plans lodged with this application received on the 10 October 2016 shall form part of this planning approval. All development shall be in accordance with the approved plans.
- 2. Include an advice note on the planning approval that:
 - (a) Planning consent is not an approval to commence construction. A separate building permit must be obtained for all work.
- 3. Note that adjacent Lot 2 (5) Sunter Place, Denham is owned by the Housing Authority who has lodged a written no objection to the proposed retaining wall.

5/0 CARRIED

Cr Cowell returned to Council Chamber at 3.49 pm and resumed the Chair.

BACKGROUND

Lot 154 is zoned 'Residential R12.5/30' under the Shire of Shark Bay Local Planning Scheme No 3 ('the Scheme'). The lot contains an existing single house and ancillary outbuilding. It has an approximate area of $943m^2$ – location plan overpage.

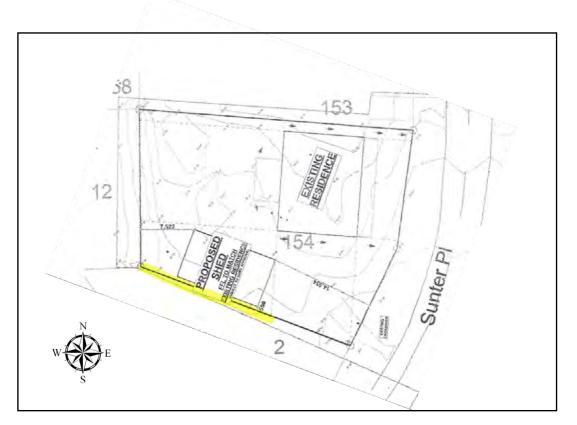


COMMENT

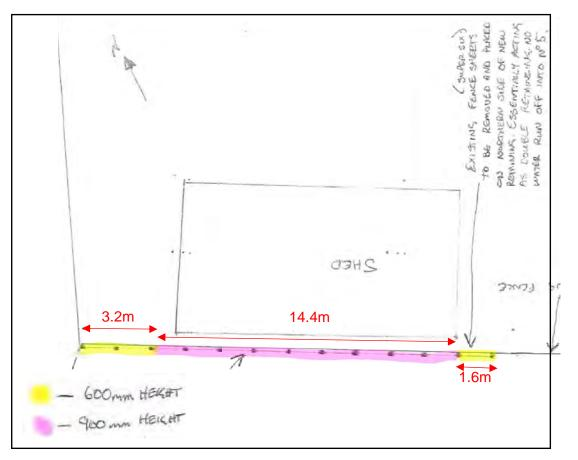
The applicant has advised that the ground level of Lot 154 is higher than adjacent Lot 2 to the south. The soil was being held up by a dividing fence which has since collapsed, and they propose to address the level difference through construction of a post and panel retaining wall along a portion of the southern boundary.



The retaining wall will be approximately 19 metres long in it's entirety. A site plan is included overpage.



The height of the retaining wall will range from 600mm (shown in yellow) to 900mm (shown in pink).



The applicant has advised the 600mm height (starting west) is for a length of 3.2 metres, the 900mm wall is for a length of 14.4 metres and the last 600mm high section will have a length of 1.6 metres. Gray & Lewis has superimposed these lengths onto the above plan (in red) for ease of reference.

• Residential Design Codes (Deemed to Comply criteria)

The Residential Design Codes include 'Deemed to Comply' requirements and "Design Criteria' for the assessment of retaining walls on Residential zoned lots.

The Residential Design Codes (R Codes) treat retaining walls similar to the walls of a building, and require them to be setback from side boundaries to meet 'Deemed to Comply' requirements.

Walls that do not exceed 0.5 metres can be located up to a lot boundary to allow for an area of landscaping, however the proposed retaining wall exceeds that height.

• Residential Design Codes (Design Principle)

The proposed retaining wall does not meet the 'Deemed to Comply' criteria of the R Codes so it has to be assessed in accordance with the following Design Principle:

'Retaining walls that result in land which can be effectively used for the benefit of residents and do no detrimentally affect adjoining properties and are designed, engineered and landscaped'.

The difference in ground level between Lot 154 and adjacent Lot 2 is an existing situation, and a retaining wall is a practical solution. It is not considered that the retaining wall will have a detrimental impact and support is recommended.

• Neighbour Comments

The adjacent Lot 2 is owned by the Housing Authority. The applicant has liaised with the Housing Authority directly who have provided an email of 'non objection' to the retaining wall.

LEGAL IMPLICATIONS

Shire of Shark Bay Local Planning Scheme No 3 – explained in the body of this report.

<u>Planning and Development (Local Planning Schemes) Regulations 2015</u> - The Planning and Development (Local Planning Schemes) Regulations 2015 were gazetted on 25 August 2015, and became effective on 19 October 2015.

The Regulations include 'Deemed Provisions' that automatically apply and override parts of the Shire of Shark Bay Local Planning Scheme No 3.

Regulation 67 outlines 'matters to be considered by Council' including and not limited to the aims and provisions of the Scheme, orderly and proper planning, any approved state policy, the compatibility of the development with its setting including to development on adjoining land, amenity, loading, access, traffic and any submissions received on a proposal.

POLICY IMPLICATIONS

There are no known policy implications associated with this matter.

<u>FINANCIAL IMPLICATIONS</u> The Shire pays consultancy fees to Gray & Lewis for advice.

<u>STRATEGIC IMPLICATIONS</u> There are no known strategic implications associated with this matter.

<u>RISK MANAGEMENT</u> This is a low risk item to Council.

VOTING REQUIREMENTS Simple Majority Required

SIGNATURES Author

L Bushby

F Anderson

Chief Executive Officer

12 October 2016

Date of Report

13.3 PROPOSED RETAINING WALL – LOT 23 (36) DENHAM ROAD, DENHAM P1107

<u>Author</u>

Liz Bushby, Gray and Lewis Landuse Planners

DISCLOSURE OF ANY INTEREST

Declaration of Interest: Gray and Lewis Nature of Interest: Financial Interest as receive planning fees for advice to the Shire – Section 5.60A of *Local Government Act 1995*

Moved Cr Capewell Seconded Cr Prior

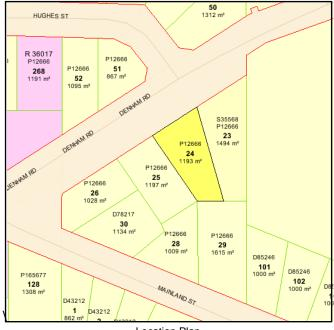
Council Resolution That Council:

- 1. Approve the planning application for a retaining wall on Lot 23 (36) Denham Road, Denham subject to the following condition:
 - (i) The plans lodged with this application shall form part of this planning approval. All development shall be in accordance with the approved plans.
- 2. Include an advice note on the planning approval that:
 - (a) Planning consent is not an approval to commence construction. A separate building permit must be obtained for all work.
- 3. Note that the adjacent landowner of Lot 24 Denham Road, Denham has no objection to the proposal.
- 4. Note that the planning application has written endorsement by all of the strata owners.

6/0 CARRIED

BACKGROUND

Lot 23 is zoned 'Residential R12.5/30' under the Shire of Shark Bay Local Planning Scheme No 3 ('the Scheme'). The lot contains four units which on separate strata lots.



Location Plan

As the retaining wall is along the common boundary and adjacent to common property all 4 unit owners have to endorse the planning application.



Individual strata owners can only sign a planning application form where all development is within their own strata lot and it does not traverse any common property. In this case the all own the driveway area 'in common'.

The applicant has obtained written consent and signatures from all of the strata owners.

COMMENT

The ground level of Lot 23 is higher than adjacent Lot 24 to the west. The soil was being held up by a dividing fence which has since collapsed, and they propose to address the level difference through construction of a retaining wall.

The site photographs below show the existing ground level difference.



View looking towards Denham Road along the common boundary between Lots 23 and 24

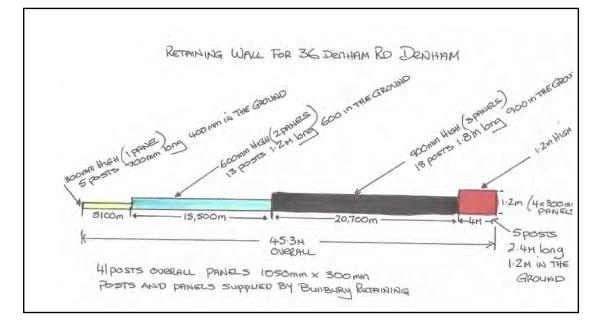


View looking south south west from Lot 23 to Lot 24

The retaining wall will be 43.5 metres long in it's entirety. A site plan is included below.



The height of the retaining wall will range from 300mm to 1.2 metres.



• Residential Design Codes (Deemed to Comply criteria)

The Residential Design Codes include 'Deemed to Comply' requirements and "Design Criteria' for the assessment of retaining walls on Residential zoned lots.

The Residential Design Codes (R Codes) treat retaining walls similar to the walls of a building, and require them to be setback from side boundaries to meet 'Deemed to Comply' requirements.

Walls that do not exceed 0.5 metres can be located up to a lot boundary to allow for an area of landscaping, however the proposed retaining wall exceeds that height.

• Residential Design Codes (Design Principle)

The proposed retaining wall does not meet the 'Deemed to Comply' criteria of the R Codes so it has to be assessed in accordance with the following Design Principle:

'Retaining walls that result in land which can be effectively used for the benefit of residents and do no detrimentally affect adjoining properties and are designed, engineered and landscaped'.

The difference in ground level between Lot 23 and adjacent Lot 24 is an existing situation, and a retaining wall is a practical solution. It is not considered that the retaining wall will have a detrimental impact and support is recommended.

• Neighbour Comments

An email of non objection has been lodged by Robert James, on behalf of his father Allan James, who owns adjacent Lot 24 Denham Road (to the west).

LEGAL IMPLICATIONS

Shire of Shark Bay Local Planning Scheme No 3 – explained in the body of this report.

<u>Planning and Development (Local Planning Schemes) Regulations 2015</u> - The Planning and Development (Local Planning Schemes) Regulations 2015 were gazetted on 25 August 2015, and became effective on 19 October 2015.

The Regulations include 'Deemed Provisions' that automatically apply and override parts of the Shire of Shark Bay Local Planning Scheme No 3.

Regulation 67 outlines 'matters to be considered by Council' including and not limited to the aims and provisions of the Scheme, orderly and proper planning, any approved state policy, the compatibility of the development with its setting including to development on adjoining land, amenity, loading, access, traffic and any submissions received on a proposal.

POLICY IMPLICATIONS

There are no known policy implications associated with this matter.

<u>FINANCIAL IMPLICATIONS</u> The Shire pays consultancy fees to Gray & Lewis for advice.

<u>STRATEGIC IMPLICATIONS</u> There are no known strategic implications associated with this matter.

<u>RISK MANAGEMENT</u> This is a low risk item to council.

<u>VOTING REQUIREMENTS</u> Simple Majority required.

SIGNATURES Author

L Bushby

Chief Executive Officer

F Anderson

Date of Report

19 October 2016

13.4 <u>PROPOSED HORIZON POWER EASEMENT – UNALLOCATED CROWN LAND LOT 3001</u> <u>HUGHES STREET, DENHAM</u> P4010

P4010

AUTHOR Liz Bushby, Gray and Lewis Landuse Planners

DISCLOSURE OF ANY INTEREST

Declaration of Interest: Gray and Lewis Nature of Interest: Financial Interest as receive planning fees for advice to the Shire – Section 5.60A of *Local Government Act 1995*

Moved Cr Ridgely Seconded Cr Capewell

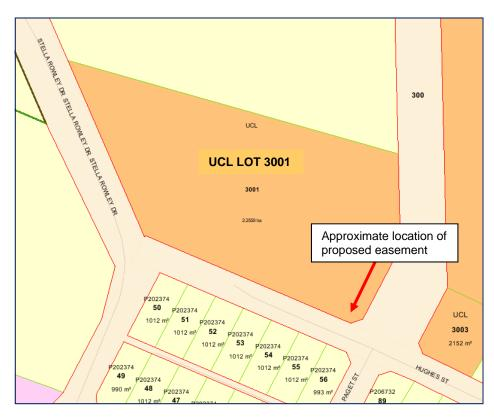
Council Resolution That Council:

1. Resolve to advise the Department of Lands that the Shire of Shark Bay has no objections to the proposed Western Power easement within Lot 3001 Hughes Street Denham.

6/0 CARRIED

BACKGROUND

Lot 3001 is Unallocated Crown Land which has street frontage to Stella Rowley Drive, Hughes Street and (unconstructed) Bellottie Street – refer location plan below. It has an area of 2.2558 hectares.



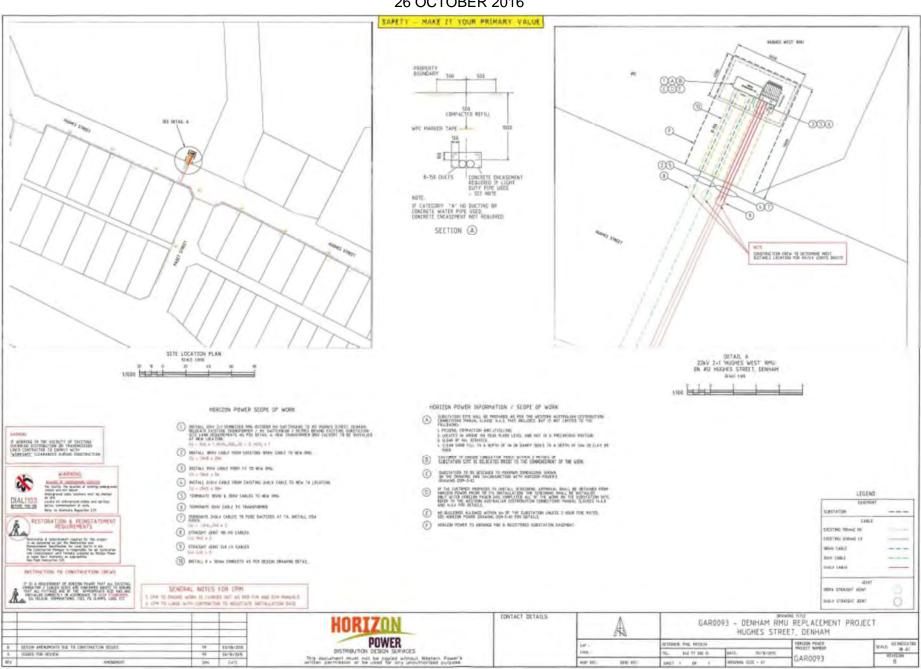
The lot is zoned 'Residential Development' under the Shire of Shark Bay Local Planning Scheme No 3 ('the Scheme').

COMMENT

The Department of Lands has requested the Shires comments on a proposal for an easement over a portion of Lot 3001.

The easement is proposed with access from Hughes Street within the south east corner of Lot 3001 – as on the next page.

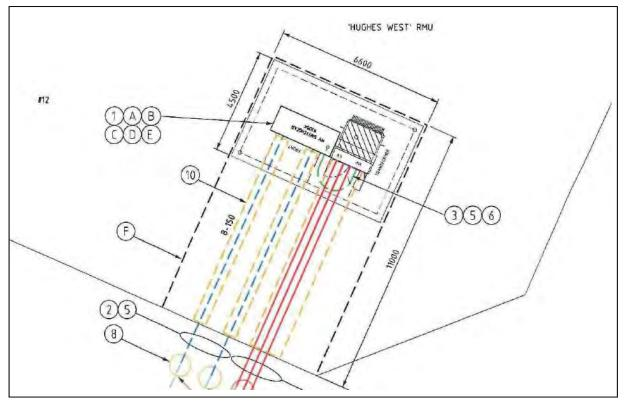
MINUTES OF THE ORDINARY COUNCIL MEETING



26 OCTOBER 2016

Department of Lands has advised as follows:

- The easement request has been lodged by Horizon Power to provide access and tenure for a substation proposed to be installed on the lot.
- The total area (including the easement and substation site) will be approximately 72.6m².



It is recommended that the proposal be supported as it will facilitate infrastructure works in the locality.

As Horizon Power is state government owned they can proceed with installation of any future sub station without the need for any planning approval. The development would be construed as a 'public work' exempt from planning consent under the Planning and Development Act 2005.

LEGAL IMPLICATIONS

Planning and Development Act 2005 - Under the Act there are exemptions for public works conducted by a 'public authority'. Horizon Power can be classified as a 'public authority' exempt from the requirement to obtain planning approval for the proposed public works.

POLICY IMPLICATIONS

There are no known policy implications associated with this matter.

FINANCIAL IMPLICATIONS

The Shire pays consultancy fees to Gray & Lewis for advice.

<u>STRATEGIC IMPLICATIONS</u> There are no known strategic implications associated with this matter.

<u>RISK MANAGEMENT</u> Not Applicable – the Shire is only commenting on a proposal.

VOTING REQUIREMENTS Simple Majority Required

SIGNATURES Author

L Bushby

Chief Executive Officer

I Anderson

Date of Report

13 October 2016

13.5 PLANNING APPLICATION FOR PROPOSED OFFSHORE AQUACULTURE OPERATION IN WATERWAYS ADJACENT TO NANGA

P4174

<u>AUTHOR</u>

Liz Bushby, Gray and Lewis Landuse Planners

DISCLOSURE OF ANY INTEREST

Declaration of Interest: Gray and Lewis Nature of Interest: Financial Interest as receive planning fees for advice to the Shire – Section 5.60A of *Local Government Act 1995*

Moved Cr Cowell Seconded Cr Ridgley

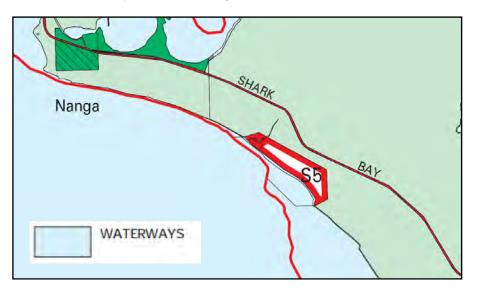
Council Resolution That Council:

- 1. Authorise the Chief Executive Officer to advertise the Planning Application (No 14/2016) lodged by TPG (Town Planners) for off shore aquiculture adjacent to Lot 2, Nanga by:
 - (i) Writing to nearby landowners and providing them with opportunity to comment within 14 days.
 - (ii) Displaying a Public Notice on the Shire noticeboard.
 - (iii) Publishing a notice in a local newspaper or newsletter.
- 2. Authorise Gray & Lewis Landuse Planners to refer the Planning Application lodged by TPG Town Planning for off shore aquaculture (adjacent to Nanga) to the Shark Bay World Heritage Advisory Committee and the Department of Parks and Wildlife as the waterways are within the Special Control Area for the Shark Bay World Heritage Property under the Shire of Shark Bay Local Planning Scheme No 3.
- 3. Note that under Regulation 66 of the Planning and Development (Local Planning Schemes) Regulations 2015 consultation with any statutory, public or planning authority is for a minimum of 42 days however Gray & Lewis will request that the Department of Parks and Wildlife provide comments as soon as practical.
- 4. Note that a further report will be referred to a future Council meeting.
- 5. Note that a revised Aquiculture Management and Environmental Monitoring Plan has been lodged to the Shire in support of the related (but separate) application for a licence being processed by the Department of Fisheries. The Management and Environmental Monitoring Plan has been referred to the Shark Bay World Heritage Advisory Committee and the Department of Parks and Wildlife for comment.
- 6. Request that the Chief Executive Officer advise TPG of this resolution. 6/0 CARRIED

BACKGROUND

• Local Scheme Reserve – Waterways

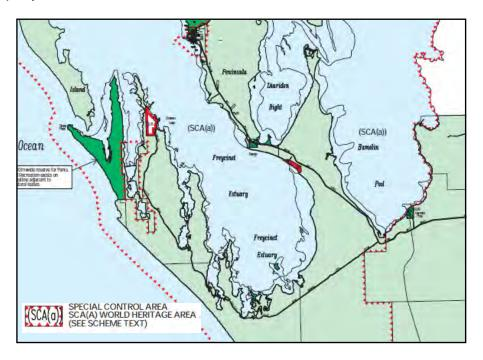
The ocean to the immediate west of Nanga is a Local Scheme Reserve for 'Waterways'. Waterways is also listed as a local scheme reserve under Clause 3.1 of the Shire of Shark Bay Local Planning Scheme No 3 ('the Scheme').



The red line on the scheme map that follows the coastline is the local government boundary. The local government boundary has changed since gazettal of the Scheme.

• Special Control Area – World Heritage

The waterway is within the Special Control Area for the Shark Bay World Heritage Property area.



• Related Matter – Application Licence to Department of Fisheries

An application for an aquaculture licence has been lodged with the Department of Fisheries. In support of the Licence Application to the Department of Fisheries an Aquaculture Management and Environmental Monitoring Plan was prepared.

The Department of Fisheries wrote to the Shire on the 21 June 2016 seeking comment on the proposal. The Department of Fisheries did not provide a copy of the Management and Environmental Monitoring Plan at that time.

The matter was referred to Council on the 21 July 2016. The Department of Fisheries was requested to place the licence on hold as the aquiculture use required planning approval under the Scheme. A copy of the Management and Environmental Monitoring Plan was requested to enable the Department of Parks and Wildlife and the Shark Bay World Heritage Advisory Committee sufficient information to make meaningful comment on the proposal.

The Department of Fisheries provided a confidential copy of the Management and Environmental Monitoring Plan which was referred to the Department of Parks and Wildlife and the Shark Bay World Heritage Advisory Committee. Both agencies raised concerns over the Management and Environmental Monitoring Plan which was reported to Council on the 28 September 2016.

The applicant was requested to lodge a revised Management and Environmental Monitoring Plan to address the issues raised. A revised Management and Environmental Monitoring Plan was lodged on the 7 October 2016 and has been referred to the Department of Parks and Wildlife and Shark Bay World Heritage Advisory Committee.

Comments on the revised Management and Environmental Monitoring Plan have not yet been received. Department of Parks and Wildlife have advised they will provide comment by the 24 October 2016.

<u>COMMENT</u>

• Description of Application

A planning application has been signed by the Department of Transport who has jurisdiction over the waterways proposed to be used for aquaculture. The planning application has been lodged so that the related aquaculture licence (and lease) can be progressed.

The applicant seeks to utilise a 400.6 hectare area for aquaculture. A copy of the application is included at the end of this report.

The proposed species include rock oyster, black lipped pearl oyster, akoya pearl oyster, shark bay pearl oyster, penguin shell, clams / cockles, sea cucumbers/sandfish, sponges and abalone.

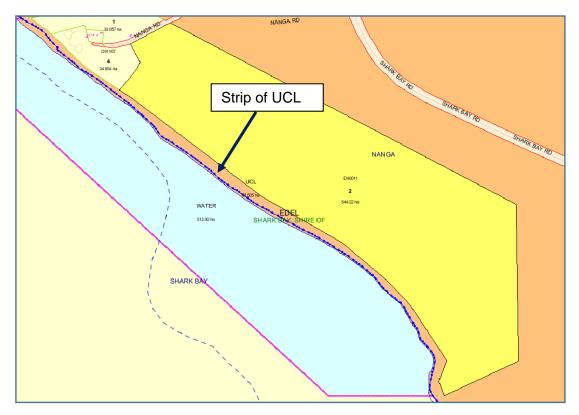
The applicant has advised that:

- A range of farming methodologies will be employed dependent on the subject species, inclusive of both surface and subsurface technologies such as longlines, fencelines, racks, baskets, panels, purpose built grow-out structures and ranching.

- There is potential for the listed species to be farmed in unison, with possible combinations of edible oyster, pearl oyster, sandfish (sea cucumbers), abalone, clam and sponge polyculture.
- The proposed aquaculture area will be appropriately demarcated in accordance with the Department of Transport requirements using a series of marker buoys/beacons.
- No additional land based infrastructure is proposed as part of this application, however, this may be explored in the future subject to further investigations as to the feasibility of such development.

Access

The applicant has advised that access to the waterway will be via a strip of Unallocated Crown Land which sits between Lot 2 and the waterline – refer plan below.



In order to secure tenure over this Unallocated Crown Land for the purposes of access, a Licence under Section 91 of the *Land Administration Act (1997)* is currently being arranged between Pan Holdings Pty Ltd ('the proponent') and the Department of Lands.

The applicant advises that it is anticipated that the Licence will be issued for a period of 24 months as an interim measure, with an easement being pursued thereafter to provide tenure in the longer term.

The Department of Lands consulted with the Shire in regards to access over the Unallocated Crown Land and the matter was considered by Council on the 28 September 2016. The Shire has notified the Department of Lands that it has no objection any licence, lease or easement over the Unallocated Crown Land.

• Advertising

The Shire has discretion to refer the application to both the Shark Bay World Heritage Advisory Committee and the Department of Parks and Wildlife in accordance with Clause 6.2.5 of the Scheme. Gray & Lewis refers the vast majority of applications within the World Heritage Area to these agencies as a standard procedure.

It is also recommended that the application be advertised to provide the wider community opportunity to make submissions.

LEGAL IMPLICATIONS

Planning and Development (Local Planning Schemes) Regulations 2015 –

Regulation 61 outlines 'development for which development approval is not required' and does not provide any exemption for development in a local scheme reserve.

The Shire has discretion to advertise applications under Regulation 64(3).

The Shire can consider any submissions received on the application as outlined in Regulation 67 which outlines 'Matters to be considered by the local government'.

Shire of Shark Bay Local Planning Scheme No 3 – Clause 3.2.1 of the Shire of Shark Bay Local Planning Scheme No 3 ('the Scheme') states that 'a person must not (a) use a Reserve; or (b) commence or carry out development on a Local Reserve, with first having obtained planning approval...'

Accordingly the proposed aquiculture use requires planning approval.

Clause 3.2.2 requires the local government to have regard the matters set out in Clause 10.2, and the ultimate purpose intended for the reserve. The Scheme does not specify any ultimate purpose of the waterway reserve.

<u>POLICY IMPLICATIONS</u> There are no policy implications relative to the report.

FINANCIAL IMPLICATIONS The Shire pays consultancy fees to Gray & Lewis for planning advice.

<u>STRATEGIC IMPLICATIONS</u> There are no known strategic implications.

<u>RISK MANAGEMENT</u> This is a low risk item to Council.

VOTING REQUIREMENTS Simple Majority Required

SIGNATURES Author

L Bushby

Chief Executive Officer

C ISushby

F Anderson

Date of Report

14 October 2016

Dur Ret 716-371



13 October 2016

Chief Executive Officer Shire of Shark Bay 65 Knight Terrace DENHAM WA 6537

Attention: Liz Bushby

DEVELOPMENT APPLICATION - PROPOSED AQUACULTURE OPERATION IN WATERWAYS ADJACENT TO LOT 2 NANGA ROAD, NANGA

TPG Town Planning, Urban Design and Heritage + Place Match, on behalf of Pan Holdings Pty Ltd, is pleased to submit the following development application seeking approval for an offshore aquaculture operation in waters adjacent to Lot 2 Nanga Road, Nanga (the subject site).

In accordance with the Shire's requirements, please find enclosed the following:

- A completed and signed 'Application for Planning Approval' form signed by the Department of Transport on behalt of the State of Western Australia pursuant to Section 267A of the Planning and Development Act 2005;
- Two (2) copies of a site plan outlining the extent of the proposed aquaculture licence/lease area; and
- A cheque in favour of the Shire of Shark Bay for \$147, being the required fee for a development application where the cost of development does not exceed \$50,000.

Background

An application for the grant of an aquaculture licence and lease (DoF Ref: L23/16 & 209/16) has been lodged with the Department of Fisheries by Pan Holdings Pty Ltd, which seeks to utilise a 400.6 hectare portion of offshore waters within Shark Bay that sits adjacent to their freehold landholding at Lot 2 Nanga Road, Nanga.

The application was subsequently referred by the Department of Fisheries to the Shire of Shark Bay for comment, where it was requested that the application be put on hold until formal planning approval is obtained. Accordingly, this application now seeks planning approval for the use of this area under the Shire of Shark Bay Local Planning Scheme No. 3 (LPS3) so that the related aquaculture lease and licence application can be progressed.

Proposal

The proposal seeks to utilise a 400.6 hectare portion of offshore waters within Shark Bay for the purposes of an aquaculture operation with the proposed lease area being largely rectangular in shape and extending in a predominantly north-south direction from the shoreline into marine waters that have been specifically excluded from the Shark Bay Marine Park. A copy of the proposed aquaculture lease area is provided as Appendix A.

PERTH OFFICE Level 7, 182 St Georges Tco PERTHWA 4000

PO Box 7375 Cloistors Square PERTHWA 4850 Tel +61 8 9289 8300 Fax +61 8 9321 6786 www.tpgwa.com.au planning@tpgwa.com.au

Chief Executive Officer Shire of Shark Bay



DEVELOPMENT APPLICATION - PROPOSED ADJACULTURE OPERATION IN WATERS ADJACENT TO LOT 2 NANGA ROAD, NANGA

It is proposed that a combination of the following species will be cultivated as part of the aquaculture operation:

- Rock Oyster (Saccostrea species 5 glomerata, 5 auaullata, 5 scyphophilla);
- Black-Lipped Pearl Oyster (Pinctodo morgaritifero);
- Akoya Pearl Oyster (Pinctada fucata);
- Shark Bay Pearl Oyster (Pinctoda dibina);
- Penguin Shell (Pteria penguin);
- Clams/Cockles (Family Veneridae species of Venus Clams endemic to Shark Bay, including Callista inpar, Gomphina undulosa, Callista planatella, Antigona lamellaris, Circe rivularis, Circe sulcate, Paphia arassisulca, Paphia semirugata, Pitar nancyae);
- Sea Cucumbers/Sandfish (Holothuria scabra & other endemic Holothurial/Stricopus species);
- Sponges (Spongidae (Order Dictyoceratida), Irinildae (Order Dictyoceratida), Thorectidae (Order Dictyoceratida), Hymedesmiliidae (Order Poealasclerida), Latrunculliidae (Order Poealasclerida), Mycalidae (Order Poealasclerida), Raspailiidae (Order Poealosclerida)); and
- Roe's Abalone (Haliotis roe).

A range of farming methodologies will be employed dependent on the subject species, inclusive of both surface and subsurface technologies such as longlines, fenceslines, racks, baskets, panels, purpose built grow-out structures and ranching. There is potential for the listed species to be farmed in unison, with possible combinations of edible oyster, pearl oyster, sandfish (sea cucumbers), abalone, clarm and sponge polyculture.

The proposed aquaculture area will be appropriately demarcated in accordance with the Department of Transport requirements using a series of marker buoys/beacons. No additional land based infrastructure is proposed as part of this application, however, this may be explored in the future subject to further investigations as to the feasibility of such development.

Access to the proposed lease area will be via a strip of Unallocated Crown Land (UCL) which sits between the proponents landholdings and the waterline. In order to secure tenure over this UCL for the purposes of access, a Licence under s. 91 of the *Land Administration Act (1997)* is currently being arranged between the proponent and the Department of Lands. It is anticipated that the Licence will be issued for a period of 24 months as an interim measure, with an easement being pursued thereafter to provide tenure in the longer term.

Planning Framework

Shire of Shark Bay Local Planning Scheme No. 3

The subject site is a Local Scheme Reserve for 'Waterways' pursuant to LPS3. Clause 3.2.1 of LPS3 states the following in relation to the use and development of a Local Reserve:

'A person must not:

- a) use a Reserve; or
- cammence or carry out development on a Local Reserve, without first having obtained planning approval under Part 9 of the Scheme."

Clause 3.2.2 of LPS3 further states that in determining an application for planning approval for the use and development of a Local Reserve, the local government is to have due regard to the matters set out in Clause 10.2 of LPS3, as well as the ultimate purpose intended for the Reserve. Whilst LPS3 is silent on the purpose of the 'Waterways' Reserve, the *Planning and Development (Local Planning Schemes) Regulations 2015* provide that the reservation is to set aside land required for significant waterways. In this regard, the proposed aquaculture operation is considered to be in conformity with the purpose of the reservation as there will be minimal modification to the waterway/marine environment from the proposed operation, while

Chief Executive Officer Shire of Shark Bay



DEVELOPMENT APPLICATION - PROPOSED AQUACULTURE OPERATION IN WATERS ADJACENT TO LOT 2 NANGA ROAD, NANGA

also having little to no impact on related activities such as commercial shipping operations or the like, owing to the remote location of the site and shallow depth of the bay in this location.

In addition to the above, the following provisions of Clause 10.2 are considered relevant to the proposal:

Provision	Response
The aims and provisions of the Scheme.	The proposal accords with the aims of LPS3 with particular reference to subsection f) which states an intention to protect and enhance the environmental values and natural resources of the local government area and promote ecologically sustainable land use and development. In this regard, the proposed development is considered to be ecologically sustainable as it involves minimal modification or impact on the marine environment, while providing a commercially viable development that will have economic benefits to the community through local employment generation and the
The requirements of orderly and proper planning including any relevant proposed new Local Planning Scheme ar amendment, or region scheme ar amendment, which has been granted consent for public submissions to be sought.	subsequent multiplier effect on the local economy. The proposed use of the site is considered to be appropriate in the context of the requirements of orderly and proper planning as it will have a negligible impact on surrounding development or land use activities owing to its remote location and in particular the approximate 800 metre separation from tourist developments on the adjacent Lot 4. In addition, the proposal is considered to align with the planning vision for the area which designates the area for intensive marine use, as discussed in the Shark Boy Regional Strategy (1997) section below.
Any approved environmental protection policy under the Environmental Protection Act 1986.	Refer to Shark Bay World Heritage Property section below.
Any relevant policy or strategy of the Commission and any relevant policy adopted by the Government of the State.	Refer to Shark Bay Regional Strategy (1997) section below.
In the case of land reserved under the Scheme, the ultimate purpose intended for the reserve.	As detailed above, the proposed aquaculture operation is considered to be in conformity with the purpose of the reservation as there will be minimal modification to the waterway/marine environment from the proposed operation, while also having little to no impact on related activities such as commercial shipping operations or the like, owing to the remote location of the site and shallow depth of
The compatibility of a use or development with its setting.	the bay in this location. The proposal is considered to be compatible with its setting as it involves only low impact farming methods and is situated in a remote location so as to not interfere with incompatible surrounding land uses or activities.
The cultural significance of any place or area affected by the development.	There is one site identified in a portion of the lease area as being of possible aboriginal heritage significance (DAA 8077 Nanga Bay 1). Advice received from The Department of Aboriginal Affairs indicates that potential impacts on this location can be mitigated by not undertaking activities within this

Chief Executive Officer Shire of Shark Bay

tog + PLACE MATCH

DEVELOPMENT APPLICATION - PROPOSED AQUACULTURE OPERATION IN WATERS ADJACENT TO LOT 2 NANGA ROAD, NANGA

	location. As such, the proponents have removed this location from the proposed access Licence with the Department of Lands and have prodivded a 20m buffer either side to further mitigate any impacts on the significance of this site.
The likely effect of the proposal on the natural environment and any means that are proposed to protect or to mitigate impacts on the natural environment.	The species proposed are filter-feeding and sediment-feeding in nature and therefore will not require supplemental feeding and will have a minimal impact on the surrounding environment. A Management and Environmental Management Plan has also been prepared for the site in accordance with the Department of Fisheries requirements for the grant of an aquaculture licence/lease. The MEMP includes an Environmental Monitoring Program to identify, monitor and manage potential environmental impacts from aquaculture activities in Shark Bay relating to water quality, sediment quality, marine fauna monitoring and injury prevention, provisioning of wildlife, lighting, genetics, broodstock collection, biofouling and biosecurity.
The preservation of the amenity of the locality.	Due to the remote location of the site and the limited extent of surrounding development, there will be little to no amenity impacts arising from the proposal. It is further noted that a separation distance of approximately 800 metres has been implemented between the lease area and the tourist development on the adjacent Lot 4 to mitigate an potential impacts on that site.
The relationship of the proposal to development on adjoining land or on other land in the locality including but not limited to, the likely effect of the height, bulk, scale, orientation and appearance of the proposal.	The proposed aquaculture operation will be of minimal impact on surrounding land as it will be confined to a designated lease area, with associated activities being largely submerged and therefore having limited visual impact.
Whether the proposed means of access to and egress from the site are adequate and whether adequate provision has been made for the loading, unloading, manoeuvring and parking of vehicles.	In terms of road access, the site is connected to the wider road network via existing linkages with Nanga Road. In addition, the proponent is in the process of dotaining the required Licence/Easement from the Department of Lands to secure tenure over the UCL which will provide an appropriate means of access to the proposed aquaculture operation from the proponents landholdings.

Shark Bay World Heritage Area

Under LPS3, the site is also located within the Shark Bay World Heritage Property Special Control Area. Clause 6.2.4 of LPS3 provides that when determining a development application, the local government is to have regard to the *Environmental Protection Authority Guidance Statement No.* 49 - Assessment of *Development Proposals in Shark Bay World Heritage Property* (GS49). GS49 states that development proposals within the Shark Bay World Heritage Property are to pay particular attention to the World Heritage values for which the Property was nominated, such as the high genetic biodiversity, species diversity and unique marine environment.

In this regard, the impact on the marine environment has been considered through the preparation of the associated Management and Environmental Management Plan which provides clarification as to potential environmental impacts, as well outlining a proposed monitoring program that will be implemented to identify, monitor and manage these impacts. Provision is made for ongoing monitoring of water and

Chief Executive Officer Shire of Shark Bay

TOG + PLACE MATCH

DEVELOPMENT APPLICATION - PROPOSED AQUACULTURE OPERATION IN WATERS ADJACENT TO LOT 2 NANGA ROAD, NANGA

sediment quality, biosecurity measures, as well as operational measures to ensure the protection of marine mammals and other aquatic species. These measures will be implemented with auditing and review being undertaken on a continuous basis to ensure the World Heritage Values of the surrounding area are not detrimentally impacted on through the proposed development.

Shark Bay Regional Strategy 1997

The Western Australian Planning Commission (WAPC) undertook a review of the Shark Bay Regional Strategy (1988) which culminated in the preparation of the Shark Bay Regional Strategy (1997) (the Strategy). The Strategy seeks to provide guidance for land, water and resource use and management in the World Heritage Property and provides specific commentary on the high level planning strategies to protect and enhanceWorld Heritage Values.

The Strategy designates the marine waters adjacent to Nanga which are the subject of this application as being for 'Intensive Marine Use'. Table 2 of the Strategy states that these areas were specifically not included within the Shark Bay Marina Park to allow for commercial development and managed intensive use such as marine facilities associated with urban, industrial, tourism and recreational activity. Clause &2.2 of the Strategy further states an intention to develop aquaculture operations in appropriate locations within the Gascoyne region including Shark Bay. It is therefore considered that the proposal is well aligned with the intentions of the Strategy, being wholly located within an area specifically designated for intensive marine uses, while also being an industry specifically advocated by the Strategy.

Summary

As demonstrated above, the proposed aquaculture operation is considered to be appropriate in the context of orderly and proper planning as it is situated in a remote location that has a limited extent of surrounding development or land use activities, and one that has environmental and climatic conditions conducive to such an operation. Extensive steps will also be undertaken to mitigate any potential impacts on the surrounding marine environment, including a detailed environmental monitoring and management program to be implemented as part of the associated Management and Environmental Management Plan.

The proposal is also considered to align with the broader planning vision for the area which specifically identifies intensive marine use for this location, as well as advocating for the development of ecologically sustainable commercial enterprises such as aquaculture operations that will provide local employment generation and will have flow on effects to the local economy.

We therefore look forward to the Shire's favourable consideration of this application and would be pleased to discuss any aspects of the proposal with you during your consideration of this submission. Should you have any queries or require clarification on any matters raised herein, please do not hesitate to contact Brandon Avery or the undersigned on (08) 9289 8300.

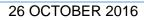
Yours sincerely TPG + PLACE MATCH


David Caddy Senior Director

TPG Town Planning, Urban Design and Heritage

5

MINUTES OF THE ORDINARY COUNCIL MEETING





13.6 <u>PROPOSED ACQUISITION OF PORTION OF LOT 3002 FRANCIS ROAD, DENHAM, (TO EXPAND</u> <u>RESERVE 33517)</u> RES 33517

<u>AUTHOR</u> Liz Bushby, Gray and Lewis Land Use Planners

DISCLOSURE OF ANY INTEREST Declaration of Interest: Gray and Lewis Nature of Interest: Financial Interest as receive planning fees for advice to the Shire – Section 5.60A of *Local Government Act 1995* Declaration of Interest: Cr Bellottie Nature of Interest: Financial Interest as Chairperson of Yadgalah Aboriginal Corporation Declaration of Interest: Cr Capewell Nature of Interest: Financial Interest as Vice Chair member of Yadgalah Aboriginal Corporation

Cr Capewell and Cr Bellottie left the Council Chamber at 3.56 pm.

Moved Cr Prior Seconded Cr Ridgley

The President invited Cr Capewell and Cr Bellottie to address the Council meeting in regards to the item in their capacity as committee members of Yadgalah Aboriginal Corporation, Cr Capewell and Cr Bellottie entered Council Chamber at 4.05 pm.

Cr Bellottie and Cr Capewell left Council Chamber at 4.12pm

Council Resolution

That Council:

- 1. Advise the Department of Lands that:
 - (a) The Shire of Shark Bay has no objections to the proposed acquisition of a portion of Unallocated Crown Land (Lot 3002) for expansion of existing Reserve 33517.
 - (b) The Shire would like to be kept informed as the acquisition is finalised so that the zoning of the Reserve can be refined / updated as part of the Scheme Review process.
- 2. Note that the zoning of any expanded reserve can be consolidated / corrected as part of the Scheme Review process.

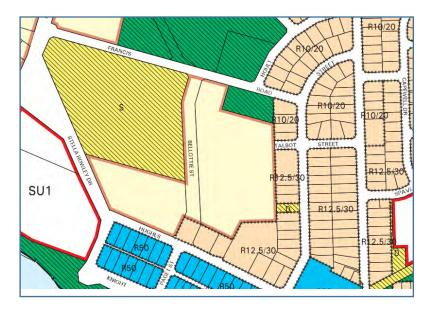
4/0 CARRIED

Cr Capewell and Cr Bellottie returned to Council Chamber at 4.17 pm.

BACKGROUND

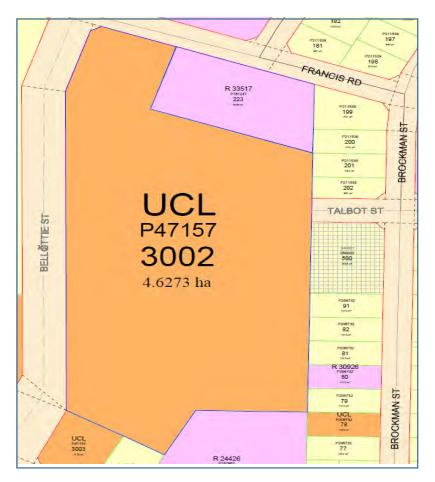
Zoning

Reserve 33517 is reserved for 'Parks and Recreation' under the Shire of Shark Bay Local Planning Scheme No 3. Adjacent Lot 3002 is zoned 'Residential Development'.



Location

Existing Reserve 33517 is located near the corner of Francis Road and Brockman Street in Denham townsite.



COMMENT

Description of Proposal

The Yadgalah Aboriginal Corporation holds a Management Order over Reserve 33517 for Community Purposes and Recreation.

Part of their mini golf course encroaches into adjacent Lot 3002 which is Unallocated Crown Land. Yadgalah Aboriginal Corporation has approached the Department of Lands seeking to acquire part of Lot 3002 to rectify the encroachment and to enable future expansion of their training facilities.

The Department of Lands has referred the proposal to the Shire for comment.



The plan below illustrates the area proposed to be acquired.

Officer Comment

The proposal is generally supported as it would resolve the issue of the golf course encroachment, and it will also strategically cater for future expansion of existing facilities.

The proposal will facilitate future development of underutilised land.

Reserve 33517 is proposed to be reserved 'civic and community' under the Shires Draft Local Planning Scheme No 4. After the Scheme is advertised the Shire will be able to consider modifications to the Draft Scheme Maps.

As part of the Scheme Review the zoning of Reserve 33517 can be extended to reflect any expanded reserve area.

LEGAL IMPLICATIONS

Shire of Shark Bay Local Planning Scheme No 3 - Discussed in the body of this report.

<u>POLICY IMPLICATIONS</u> There are no policy implications relative to this report.

FINANCIAL IMPLICATIONS The Shire pays consultancy fees to Gray & Lewis for planning advice.

<u>STRATEGIC IMPLICATIONS</u> Draft Shire of Shark Bay Local Planning Scheme No 4 – discussed in the body of this report.

<u>RISK MANAGEMENT</u> This is a low risk item to Council.

VOTING REQUIREMENTS Simple Majority Required

SIGNATURES Author

L Bushby

F Anderson

Chief Executive Officer

Date of Report

29 September 2016

14. BUILDING REPORT

There is no building report for the October 2016 Council meeting.

15. <u>HEALTH REPORT</u>

15.1 <u>AMENDED HEALTH ACT 1911 AND THE NEW PUBLIC HEALTH ACT 2016</u> PH00012

AUTHOR ENVIRONMENTAL HEALTH OFFICER

DISCLOSURE OF ANY INTEREST NIL

Moved Cr Ridgley Seconded Cr Prior

Council Resolution

That Council note the report from the Environmental Health Officer in regards to the new *Public Health Act 2016.*

6/0 CARRIED

BACKGROUND

On 25 July 2016 the Western Australian Parliament passed legislation to adopt the new *Public Health Act 2016* (new Act), together with the supporting *Public Health (Consequential Provisions) Act 2016*. These Acts will repeal much of the *Health Act 1911* and are designed to better protect and promote the health of all Western Australians. The Acts will be progressively introduced over the next 3 to 5 years.

COMMENT

The purpose of the Act is to:

- 1. Promote and improve public health and wellbeing and to prevent disease, injury, disability and premature death.
- 2. Protect individuals and communities from diseases and other public health risks and to provide, to the extent reasonably practicable, a healthy environment for all Western Australians.
- 3. Promote the provision of information to individuals and communities about public health risks.
- 4. Encourage individuals and communities to plan for, create and maintain a healthy environment.
- 5. Provide for the prevention or early detection of diseases and other public health risks, and certain other conditions of health.
- 6. Support programmes and campaigns intended to improve public health.
- 7. Facilitate the provision of information to decision-making authorities about public health risks and benefits to public health that may result from certain proposals.
- 8. Provide for the collection, disclosure and use of information about the incident and prevalence of diseases, other public health risks in the State and certain other conditions of health, for research or public health purposes.

- 9. Reduce the inequalities in public health of disadvantaged communities.
- 10. Provide for functions in relation to public health to be performed by the State and local governments.

There are five principles of the Act:-

<u>Sustainability</u> – Ensure that our decisions and actions not only benefit people today, but do not have adverse consequences for future generations.

<u>Precautionary</u> – When there is limited scientific evidence it is better to 'err on the side of caution' to protect public health.

<u>Proportionality</u> – Decisions and responses should be made proportionate to the public health risk present.

<u>Intergenerational Equity</u> – The present generation should ensure that public health is maintained or enhanced to ensure future generations benefit.

<u>Local Government</u> – The functions of local governments in relation to public health should be acknowledged and respected through its involvement is a range of activities that include –

- Planning processes
- Environmental monitoring and management
- Health promotion and
- More traditional public health concerns such as:
 - Waste management
 - Prevention of infectious diseases
 - o Food safety, and
 - Monitoring drinking water quality.

The Crown is bound by the Act, however, the Crown can apply to the Minister for an exemption for up to 10 years to give it time to become compliant. Whether an exemption can be extended after 10 years is unknown. The Crown cannot be exempt from compliance with the following Parts of the Act:

- Part 9 Notifiable infectious diseases and related conditions
- Part 11 Serious public health incident powers
- Part 12 Public Health emergencies
- Part 15 Inquiries
- Part 16 Powers of entry, inspection and seizure
- Part 18 Liability, evidentiary and procedural matters, and
- Part 19 Miscellaneous matters.

Some people believe that Local Governments will be required to play a more active part in improving the health of their communities. Whether this is just through the identification of health issues within the community such as a large number of people suffering from obesity or asthma or diabetes and acknowledging this in its local Public Health Plan and Public Health Policies, or whether the Local Government is required to provide means to actively combat these health issues is unclear at present.

The State Government will prepare a Public Health Plan. Local Governments will need to write and submit to the Health Department its Public Health Plan within 2 years of stage 5 of the implementation being implemented (that is in approximately 5 years' time).

The new Public Health Act 2016 will be less prescriptive than the old Health Act 1911 and will be based on the health risk to the community. Similar to the Building legislation which allows for alternative means or applications to meet certain standards or criteria, the new Act will be written in the same way. Officers have always had the ability to consider alternative methods or means to some extent but now individual interpretations are likely to mean less uniformity across the State.

Reference to Environmental Health Officers is being removed and replaced with Authorised Officers. An Authorised Officer is someone that the Local Government appoints to carry out certain tasks. Authority identification cards are issued by the Local Government.

The Health Department of Western Australian Environmental Health Directorate (EHD) has recently advised that its role will become a broader state-wide system manager. The Directorate's changes will be phased in over five years as the new Act is implemented. The Western Australian Environmental Health Directorate has identified improvements in the process of environmental health licensing to reduce red-tape. The Western Australian Environmental Health Directorate will be restructured to continue to provide core health services, supported by system support and licensing, with team members channelled into being Risk Assessors (remain specialised in key fields of food, water, hazards, radiation and science, and policy), and Functional Streams (responsible for risk management and streamlining processes across the Western Australian Environmental Health Directorate.

Attached is some additional information regarding this legislation changes and includes some Frequently Asked Questions and Answers regarding the new Acts which may be of interest to Council.

LEGAL IMPLICATIONS

There are no policy implications relative to this report

POLICY IMPLICATIONS

There are no policy implications relative to this report

FINANCIAL IMPLICATIONS

Council may need to budget for a consultant to draft its local Public Health Plan and Policies (depending on how extensive the Plan and Policies need to be) in 5 years' time, but there may be other financial implications that are identified as the new Act is implemented.

<u>STRATEGIC IMPLICATIONS</u> There are no strategic implications relative to this report, but the Community Strategic Plan will need to include or reflect outcomes identified in the local Public Health Plan when next reviewed.

RISK MANAGEMENT

This is a low risk item to Council.

The new Public Health Act 2016 and the Public Health (Consequential Provisions) Act 2016, along with the amendments to the Health Act 1911 will occur over the next 3 to 5 years.

VOTING REQUIREMENTS Simple Majority Required

SIGNATURES Author

Chief Executive Officer

I Anderson

Date of Report

5 October 2016

Legislation Update Amended Health Act 1911 (amended on 25 July 2016) and the Public Health Act 2016

About the Public Health Act 2016

The Public Health Act 2016 (new Act), together with the supporting Public Health (Consequential Provisions) Act 2016, are now law in Western Australia.

These Acts will repeal much of the outdated Health Act 1911 and are designed to better protect and promote the health of all Western Australians.

As there is a significant amount of work required to transition to the new regulatory framework, the Acts will be progressively introduced over the next 3 to 5 years.

FAQs

Q. What is the purpose of the new Act?

A. The Public Health Act 2016 provides a flexible and proactive framework for the regulation of public health, with key features including:

- Promoting public health and well-being in the community
- Helping to prevent disease, injury, disability and premature death
- Informing individuals and communities about public health risks
- Encouraging individuals and their communities to plan for, create and maintain a healthy environment
- Supporting programs and campaigns intended to improve public health
- Collecting information about the incidence and prevalence of diseases and other public health risks for research purposes
- Reducing the health inequalities in public health of disadvantaged communities.

Q. Why is WA's public health legislation being changed?

A. New and modern law is needed to protect the health of Western Australians. The Health Act 1911 is limited in that it:

- Makes reference to out-dated public health risks and issues (eg. Removal of night soil, and lime washing walls after a person with an infectious disease has left a boarding house, etc)
- Deals with issues that have since been captured by other legislation
- Does not address emerging public health issues such as bio-terrorism, new industries and epidemic chronic diseases
- Is prescriptive and reactive.

The Public Health Act 2016 provides a modern, flexible and proactive risk based framework for the regulation of public health.

Q. What are the key features of the new Act?

- A. The key features are as follows:
 - A risk based framework which provides a set of regulatory tools which can be applied to regulate any given risk to public health
 - The binding of the Crown which gives effect to the principle that all persons are entitled to the same public health standards
 - A modern framework for infectious diseases that uses four public health tools to aid in the prevention and control of the spread of infectious diseases and related conditions
 - A modern framework for public health emergencies which provided for the exercise of wide scale where there is an overwhelming need to take action to protect public health
 - Public health planning that requires government to take a strategic and forward thinking approach to protecting and promoting public health
 - Public health assessments that provide for an assessment of the public health risks and benefits arising from particular proposals to be undertaken in conjunction with existing approval processes
 - A coordinated and streamlined approach to regulation that provides that all regulation relating to broad policy areas will be consolidated and streamlined into single regulatory instruments
 - Appropriate penalties that will deter unlawful conduct thereby preventing or minimising harm to public health

Q. When does the new Act take effect?

A. As there is a significant amount of work required to transition to the new regulatory framework, the Public Health Act 2016 will be implemented in a staged manned over the next 3 to 5 years.

This means that the old Health Act 1911 (which will be known as the Health (Miscellaneous Provisions) Act 1911), and all regulations made under the Health Act 1911, will continue to be the main enforcement tool, until the new provisions of the Public Health Act 2016 are proclaimed over the coming years.

There will be five stages of implementation:-

Stages 1 and 2 -

Stage 1 will come into operation upon Royal Assent of the new legislation and stage 2 on the following day. These 2 stages involve various technical matters required to facilitate the transition from the Health Act 1911 to the Public Health Act 2016. During this process the Health Act 1911 and its associated regulations, by-laws and local laws will remain in force. Local Government Preparation

The first six months following Royal Assent should be considered business as usual for local government, who are to continue to enforce the Health Act 1911 and subsidiary legislation.

While these introductory stages will have no practical implications for local governments, local governments will need to start preparing for stage 3. The Department of Health will work closely with local governments in the lead up to stage 3 providing further information on how to prepare for this stage.

Stage 3 -

Stage 3 will occur on a date fixed by proclamation, although it is anticipated this will occur within 6 months of the date of Stages 1 and 2.

During this stage, key elements of the administrative framework provided by Part 2 of the Public Health Act 2016 will come into operation to replace the equivalent administrative framework provided by Part II of the Health Act 1911. This includes provisions establishing the Chief Health Officer and enabling enforcement agencies to designate authorised officers for the purposes of the Act.

Technical amendments will also be made to facilitate the transition from the old to the new legislation. This will include making relevant amendments to the Health Act 199 and its associated regulations and by-laws, to replace references to:

- The "Health Act 1911" with references to the "Health (Miscellaneous Provisions) Act 1911"
- "Executive Director, Public Health" with references to "Chief Health Officer"
- "environmental health officer" with references to "authorised officer".

The following regulations and by-laws made under the Health (Miscellaneous Provisions) Act 1911 will also be repealed:

- Annual Report Form (Local Authorities) Regulations
- Form for Result of Sample Analysis Regulations
- Health Act (Local Authorities Sewerage Undertakings) Model By-Laws
- Local Health Boards (Annual Statement of Accounts) regulations 1961
- Model By-laws Handling Dead Bodies
- Model By-laws Series "A".

All other regulations, by-laws and local laws made under the Health (Miscellaneous Provisions) Act 1911 will remain in operation.

Local government preparation

In order to minimise the impact on local governments, section 312 of the Public Health Act includes a transitional provision. Under that section, persons who are currently appointed as environmental health officers will be deemed to be designated as authorised officers for the purpose of the Public Health Act, the Health Act and a range of other relevant Acts. To prepare for this stage, local governments should:

- Identify all persons who hold a current appointment as an environmental health officer
- Issue to each of those persons a certificate of authority in accordance with section 30
 of the Public Health Act
- Prepare and maintain a list of those authorised officers in accordance with section 27 of the Public Health Act.

Designations of persons to whom the transitional provision does not apply are to be made in accordance with Part 2 Division 4 of the Public Health Act.

It is noted that an amendment will be made to section 3.5 of the Local Government Act 1995 to authorise local laws for matters relating to public health to be made under that Act.

Local governments are encouraged to utilise this mechanism for all new local laws in anticipation of the repeal of the local law making powers provided by the Health (Miscellaneous Provisions) act 1911 in stage 5. The Department of Health will be coordinating a working group comprising of representatives from the Department, Western Australian Local Government Association (WALGA) and local governments to consider the new regulatory framework and what it means for existing health local laws.

<u>Stage 4 –</u>

Stage 4 will occur on a date fixed by proclamation.

Provisions in the Public Health Act relating to notifiable infectious diseases and related conditions, prescribed conditions of health, serious public health incident powers and public health emergencies will commence during this stage.

Equivalent provisions in the Health (Miscellaneous Provisions) Act 1911 and regulations made under that Act will be repealed.

Local government preparation

No action is required by local governments to implement this stage.

<u>Stage 5 –</u>

Stage 5 will occur on a date fixed by proclamation and will be the most significant stage of implementation for enforcement agencies as it represents the point at which they move from the framework provided by the Health (Miscellaneous Provisions) Act 1911 to the Public Health Act 2016.

The development of new regulations under the Public Health Act 2016 relating to environmental health matters will commence, and feature provisions for:

- The built environment
- Water
- Body art and personal appearances
- Pests and vectors.

Equivalent provisions in the health (Miscellaneous Provisions) Act 1911 and regulations and by-laws made under that Act will be repealed.

The following provisions will also commence with the enforcement provisions:

- Public Health Planning
- Public Health Assessments and
- Registration and Licensing.

Local government preparation

Stage 5 will be the most significant stage of implementation for local government.

The Department of Health will work closely with local government in the lead up to this stage, including consulting in respect of the development of required regulations.

Q. What is meant by the general public health duty?

A. The centrepiece of the Act is the legal duty on all persons to conduct their activities in a way that does not cause harm to the health of others.

In essence, we all have a legal responsibility to protect another person from harm.

If a person is found to breach the general duty by putting another person's health at risk, further enforcement action can be taken under the Act.

Q. Who enforces the new Act?

A. Local governments are the recognised enforcement agency for public health matters within their jurisdiction.

Local governments delegate the power to enforce the Act to "authorised Officers" (previously known as environmental health officers). Authorised officers are responsible for investigating any public health related matter.

Q. Will the Health Act 1911 be retained?

A. Yes. The Health Act 191 will be retained in an amended format and re-named the Health (Miscellaneous Provisions) Act 1911. It will contain various matters relating to public health such as community health centres, child health and Mortality Committees.

Q. What will happen to the regulations under the old Act?

A. There are 45 regulations made under the Health Act.

The following regulations will be retained under the Health Act (re-named the Health (Miscellaneous Provisions) Act 1911):

- Health (Notifications by Midwives) Regulations 1994
- Health (Rottnest Island) By-Laws

- Health (Section 335(5)(d) Abortion Notice) Regulations 1998
- Notification of Stillbirth and Neo-Natal Death Regulations
- Registration, Enforcement and Discharge of Local Authority Charges on Land, Regulations.

The following regulations will be repealed in Stage 3 of implementation:

- Annual Report Form (Local Authorities) Regulations
- Form for Result of Sample Analysis Regulations
- Health Act (Local Authorities Sewerage Undertakings) Model By-Laws
- Local Health Boards (Annual Statement of Accounts) regulations 1961
- Model By-laws Handling Dead Bodies
- Model By-laws Series "A".

The following regulations will be transitioned under the Public Health Act during Stage 4 of implementation:

- Blood and Tissue (Transmissible Diseases) Regulations 1985
- Health (Cervical Screening Register) Regulations 1991
- Health (Notification of Lead Poisoning) Regulations 1985
- Health (Notification of Stimulant Induced Psychosis) Regulations 2010
- Health (Western Australian Cancer Register) Regulations 2011
- Health (Western Australian Register of Developmental Anomalies) Regulations 2010.

The remaining regulations will be repealed. Where required, new regulations will be made in accordance with the regulatory framework provided by the Public Health Act.

The timeline for implementation Stages 1 to 5 outlined above gives further details of the staged approach to implementing the Act.

Q. How will the Act be enforced?

A. A graduated process of enforcement action is provided in the new legislation to give people the opportunity to discuss compliance issues with a local government authorised officer and take the necessary steps to comply.

Where a person does not comply, the Public Health Act 2016 provides four main types of enforcement options:

Enforcement Options

Enorement Options	
Infringement	An infringement notice is a notice that the person to whom it is directed has
Notice	committed an offence under a regulation, and requires payment of a specified
	monetary amount for the offence within a specified time.
Improvement	An improvement notice is a written legal notice that either requires or prohibits
Notice	a person from taking specified action. There are no penalties associated with a
	failure to comply with an improvement notice.
Enforcement Order	An enforcement order is a written legal order that orders specific action to be
	taken or prohibits action to be taken by a person. Non-compliance with an
	enforcement order gives rise for prosecution.
Prosecution	In cases that warrant prosecution in a court of law.

Changes in Penalties

The new legislation prescribes significantly higher penalties that can be applied to people who create public health risks. The aim is to deter unlawful conduct and prevent or minimise harm to public health.

It is the responsibility of the Courts to determine the appropriate punishment and penalties that apply.

<u>Fees</u>

Local government have an important role in enforcing public health legislation within their local jurisdiction.

In order to fund the cost of administration, inspection regimes and other service provision, local government are now able to charge a fee for service in accordance with Sect 6.16(2) of the Local Government Act 1995.

Local Government Enforcement Agencies

A number of resources are being developed to assist enforcement agencies to prepare for the implementation of the new Act. These include:

- o Timeline to implement the Public Health Act 2016
- o Public Health Act Toolkit for Local Government
- Public Health Planning.

The Crown – the Binding or the Crown and the Exemptions

The Public Health Act binds the Crown which means the Crown is required to comply with the provisions of the Act and new regulations.

However, it is recognised that some Crown and Crown authorities may not be capable of achieving immediate compliance with the Act. This is because improvements to infrastructure or service delivery to meet health requirements may only be achieved in the medium to long term.

The Act recognises that incremental measures may be required, and in appropriate circumstances the Minister for Health may exempt the Crown or a Crown authority from compliance with specific provisions of the Act or regulations.

Local government will primarily be the enforcement agency responsible for enforcing the Act on Crown land.

The Crown or a Crown authority may submit a request to the Minister for Health seeking an exemption under Part 17 from compliance with the Act.

An exemption may be granted from one or more provisions of the Act, or from one or more provisions of the regulations, or from a combination of both. An exemption can be issued for a period of up to 10 years.

The Crown or Crown authority may apply for an exemption by submitting a request in writing to the Minister. The request should include a completed copy of the Department's preferred exemption request form and any other relevant documentation.

The Crown cannot be exempt from the provisions of the following Parts of the Act:

- Part 9 Notifiable infectious diseases and related conditions
- Part 11 Serious public health incident powers
- Part 12 Public Health emergencies
- Part 15 Inquiries
- Part 16 Powers of entry, inspection and seizure
- Part 18 Liability, evidentiary and procedural matters
- Part 19 Miscellaneous matters.

~~~~~

## 16. WORKS REPORT

There are no works reports for the October 2016 Ordinary Council meeting.

## 17. TOURISM, RECREATION AND CULTURE REPORT

There are no tourism, recreation and culture reports for the October 2016 Ordinary Council meeting.

## 18. MOTIONS OF WHICH PREVIOUS NOTICE HAS BEEN GIVEN

There are no motions of which previous notice having been given.

# 19. URGENT BUSINESS APPROVED BY THE PERSON PRESIDING OR BY DECISION

The President thanked all Shire staff for their efforts over the Festival of Discovery – Shark Bay 1616 event.

## 20. MATTERS BEHIND CLOSED DOORS

# 21. DATE AND TIME OF NEXT MEETING

The next Ordinary meeting of the Shark Bay Shire Council will be held on the 30 November 2016 commencing at 3.00 pm.

## 22. CLOSURE OF MEETING

With no further business the President closed the Ordinary Council meeting closed at 4.21pm.